

Planning Commission Staff Report

Meeting Date: February 5, 2019 Agenda Item: 9B

REGULATORY ZONE AMENDMENT CASE NUMBER: WRZA18-0009 (Club at Arrowcreek)

BRIEF SUMMARY OF REQUEST: Amendment to the Southwest Regulatory Zone Map from High

Density Rural (HDR) on ±140.12 acres and Low Density Suburban (LDS) on ±8.94 acres to Park and Recreation (PR)

on ±149.06 acres

STAFF PLANNER: Planner's Name: Julee Olander

Phone Number: 775.328.3627

E-mail: jolander@washoecounty.us

DESCRIPTION

For possible action, hearing, and discussion to amend the Southwest Truckee Meadows Regulatory Zone Map, changing the Regulatory Zone from High Density Rural (HDR) (1 dwelling unit / 2 acre) on ±140.12 acres and Low Density Suburban (LDS) (1 dwelling unit / 1 acre) on ±8.94 acres to Park and Recreation (PR) on ±149.06 acres located at 2905 E. Arrowcreek Pkwy, and, if approved, authorize the chair to sign a resolution to this effect.

Applicant:/Property Owner: Lucky Star Golf, LLC

Location: 2905 E Arrowcreek Pkwy.

APN: 152-021-03 Parcel Size: ±149.06

Master Plan: Rural Residential (RR)
Regulatory Zones: Low Density Suburban

(LDS) & High Density

Rural (HDR)

Area Plan: Southwest Truckee

Meadows

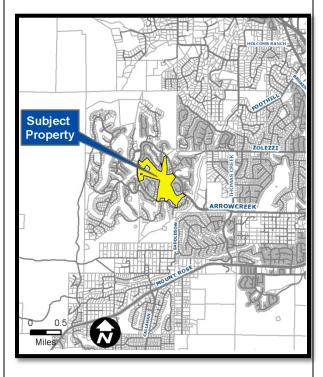
Citizen Advisory Board: South Truckee

Meadows/Washoe Valley Authorized in Article 821,

Development Code: Authorized in Article 821, Amendment of Regulatory

Zone

Commission District: 2 – Commissioner Lucey



REGULATORY ZONE AMENDMENT STAFF RECOMMENDATION



DENY

POSSIBLE MOTION

I move that, after giving reasoned consideration to the information contained in the staff report and information received during the public hearing, the Washoe County Planning Commission adopt the Regulatory Zone Amendment Case Number WRZA18-0009 for Lucky Star Golf LLC, having made all six findings in accordance with Washoe County Code Section 110.821.15(d).

(Motion with Findings on Page 12)

Staff Report Contents

Explanation and Processing of a Regulatory Zone Amendment	3
ANALYSIS	5
Current Conditions	5
Change of Conditions	5
Desired Pattern of Growth	8
Compatible Land Uses	8
South Truckee Meadows/Washoe Valley Citizen Advisory Board (CAB)	9
Public Notice	9
Agency Comments	10
Staff Comment on Required Findings	10
Possible Motion for Regulatory Zone Amendment	12
Exhibit Contents	
Regulatory Zone Amendment Resolution	Exhibit A
Project Application	Exhibit B
Public Noticing Map	Exhibit C
Agency Comments	Exhibit D

South Truckee Meadows/Washoe Valley CAB minutesExhibit E

Explanation and Processing of a Regulatory Zone Amendment

The following explains a Regulatory Zone Amendment, including its purpose and the review and evaluation process involved for an application with such a request.

The purpose of a Regulatory Zone Amendment (RZA) is to provide a method for amending the Regulatory Zone Maps of Washoe County. The Regulatory Zone Maps depict the Regulatory Zones (i.e. zoning) adopted for each property within the unincorporated area of Washoe County. The Regulatory Zones establish the uses and development standards applied to each property.

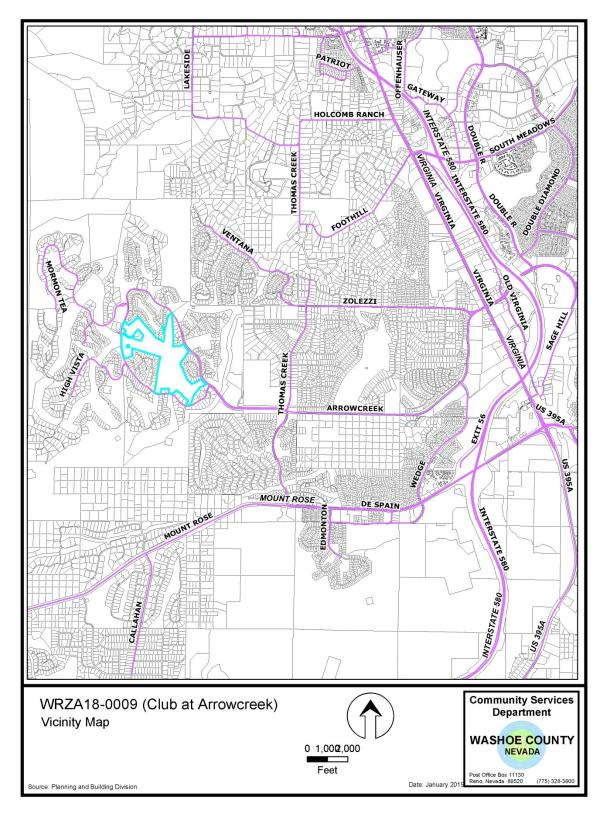
Regulatory zones are designed to implement and be consistent with the Master Plan by ensuring that the stability and character of the community will be preserved for those who live and work in the unincorporated areas of the County. A regulatory zone cannot be changed if it conflicts with the objectives or policies of the Master Plan, including area plans that further define policies for specific communities. The Master Plan is the blueprint for development within the unincorporated County. Pursuant to NRS 278, any action of the County relating to zoning must conform to the Washoe County Master Plan.

Evaluation of the proposed Regulatory Zone Amendment involves review for compliance with countywide policies found in Volume One of the Washoe County Master Plan and applicable area plan policies found in Volume Two of the Washoe County Master Plan. If the subject parcel(s) is within a Specific Plan, Joint Plan or Community Plan found in Volume Three of the Master Plan, then supplemental review shall be required to ensure compliance with the applicable plan. Additionally, the analysis includes review of the proposed amendment against the findings found in Article 821 of the Washoe County Development Code and any findings as set forth in the appropriate Area Plan.

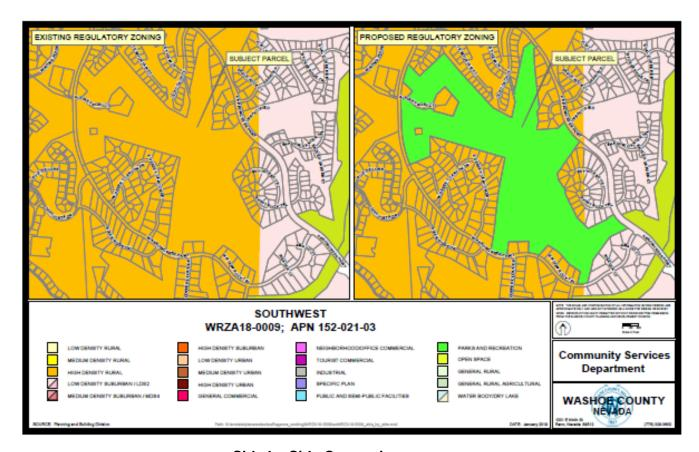
Requests to change a regulatory zone affecting a parcel of land or a portion of a parcel are processed under Article 821, Amendment of Regulatory Zone, of the Washoe County Development Code. Rezoning or reclassification of a lot or parcel from one Regulatory Zone to another requires action by both the Planning Commission and the Board of County Commissioners.

The Planning Commission may deny a Regulatory Zone Amendment or it may recommend approval or modification of an amendment to the Board of County Commissioners. Upon an affirmative recommendation by the Planning Commission, the Board of County Commissioners is required to hold a public hearing which must be noticed pursuant to WCC Section 110.821.20. Final action is taken by the Board of County Commissioners who may adopt, adopt with modifications, or deny the proposed amendment.

This amendment to the Southwest Truckee Meadows Regulatory Zone Map is proposing to change from ±140.12 acres High Density Rural (HDR) and ±8.94 acres Low Density Suburban (LDS) to ±149.06 acres Park and Recreation (PR).



Vicinity Map



Side by Side Comparison
Proposed Regulatory Zone Map & Existing Master Plan Map

ANALYSIS

Current Conditions

The parcel was developed in 1999 with a private golf course, club house and associated facilities. The current zoning on the parcel is High Density Rural (HDR) on ±140.12 acres and Low Density Suburban (LDS) on ±8.94 acres. These regulatory zones are typically intended to create and preserve areas for single-family dwellings. The setbacks and lot densities support residential uses and help maintain a residential neighborhood character.

Change of Conditions

The request is to change the regulatory zone to Parks and Recreation (PR) on the whole 149.06 acre site. The Parks and Recreation Regulatory Zone is intended for parks, golf courses, ski resorts and other active and passive recreational uses, for either public or private facilities. The current recreational uses are compatible and supportive with the surrounding residential regulatory zones and will not adversely affect the health, welfare or safety of persons residing or working in the vicinity or be detrimental to the public health, safety and welfare. The surrounding parcels have HDR, LDS and Open Space regulatory zones, which are compatible with the PR regulatory zone (See the map above or compatibility table on page 9). The change to the PR regulatory zone will better describe and define the uses that have been and will continue to occur on the site. The proposed Regulatory Zone amendment will allow for passive and active

recreation use types that will help support future uses proposed to enhance the existing golf course operations.

Consistency with Master Plan and Regulatory Zone Map

Master plan amendments and regulatory zone amendments are to be reviewed for consistency with applicable policies and action plans of the Washoe County Master Plan. The following Master Plan policies and programs are applicable to the proposed amendment requests.

Southwest Truckee Meadows Area Plan- Volume Two of the Washoe County Mater Plan

Goal One: The pattern of land use designations and the specific allowed land uses in the Southwest Truckee Meadows Area Plan will implement the community character described in the Character Statement.

- SW.1.4 The following Regulatory Zones are permitted within the ArrowCreek Wildland Transition Suburban Character Management Area:
 - a. General Rural (GR One unit per 40 acres).
 - b. Low Density Rural (LDR One unit per 10 acres).
 - c. Medium Density Rural (MDR One unit per 5 acres).
 - d. Low Density Suburban (LDS One unit per 1 acre).
 - e. Public/Semi-public Facilities (PSP).
 - f. Parks and Recreation (PR).
 - g. Open Space (OS).
 - h. High Density Rural (HDR) Limited to the areas designated HDR as of the effective date of this plan.

Staff Comment: This proposed regulatory zone change to PR is within the Arrowcreek Wildland Transition Suburban Character Management Area and PR is a permitted regulatory zone.

Goal Four: Resources key to the preservation and implementation of the character described in the Character Statement will be protected and, where possible, enhanced.

SW.4.2 Washoe County will cooperate with other agencies, institutions, and local residents to ensure that recreational, educational and scientific activities based on the area's key resources will be supported and encouraged, particularly where those activities contribute to the character of the local community and are beneficial to the broader region.

Staff Comment: Parks and Recreation Regulatory Zoning will contribute to the character of the community by classifying the area with a regulatory zone classification that depicts the current uses on the parcel.

- SW.20.1 In order for the Washoe County Planning Commission to recommend the approval of ANY amendment to the SWTM Area Plan, the following findings must be made:
 - a. The amendment will further implement and preserve the Vision and Character Statement.
 - b. The amendment conforms to all applicable policies of the SWTM Area Plan and the Washoe County Master Plan, and the Regional Water Management Plan.

c. The amendment will not conflict with the public's health, safety or welfare.

<u>Staff Comment</u>: The proposed change is not in conflict with these findings and will implement the Vision and Character Statement, will meet all of the Southwest Truckee Meadows Area Plan policies and not conflict with or diminish the public's health, safety or welfare, including possible effects upon water quality and quantity.

- SW.20.3 In order for the Washoe County Planning Commission to recommend approval of any amendment involving a change of land use, the following findings must be made:
 - a. The impacts of the amendment are within commonly accepted thresholds of sustainable resource management and the county's ability to manage the conservation of the area's character will not be compromised.
 - b. A feasibility study has been conducted, commissioned and paid for by the applicant, relative to municipal water, sewer and storm water that clearly identifies the improvements likely to be required to support the intensification, and those improvements have been determined to be in substantial compliance with all applicable existing facilities and resource plans for SWTM by the Department of Water Resources. The Department of Water Resources will establish and maintain the standards and methodologies for these feasibility studies.
 - c. A traffic analysis has been conducted that clearly identifies the impact to the adopted level of service within the Southwest Truckee Meadows planning area and the improvements likely to be required to maintain/achieve the adopted level of service. This finding may be waived by the Department of Public Works for projects that are determined to have minimal impacts. The Department of Public Works may request any information it deems necessary to make this determination.
 - d. For amendments that propose new or intensified commercial land use, the scale of the intended use shall be shown to be community serving in nature. Casinos are not appropriate in the Southwest Truckee Meadows planning area.
 - e. For residential land use intensifications, the potential increase in residential units will not exceed Washoe County's applicable policy growth level for the SWTM Area Plan, as established under Goal One.
 - f. If the proposed intensification will result in a drop below the established policy level of service for transportation (as established by the Regional Transportation Commission and Washoe County) within the Southwest Truckee Meadows planning area, the necessary improvements required to maintain the established level of service are scheduled in either the Washoe County Capital Improvements Program or Regional Transportation Improvement Program within three years of approval of the intensification. For impacts to regional roads, the Washoe County Planning Commission, upon written request from the Regional Transportation Commission, may waive this finding.
 - g. If roadways impacted by the proposed intensification are currently operating below adopted levels of service, the intensification will not require infrastructure improvements beyond those articulated in Washoe County and regional transportation plans AND the necessary improvements are

scheduled in either the Washoe County Capital Improvements Program or Regional Transportation Improvement Program within three years of approval of the intensification.

- h. Proposed amendments shall complement the long range plans of facilities providers for transportation, water resources, schools and parks as reflected in the policy growth level established in Policy 1.2.
- i. If the proposed intensification results in existing public school facilities exceeding design capacity and compromises the Washoe County School District's ability to implement the neighborhood school philosophy for elementary facilities, then there must be a current capital improvement plan or rezoning plan in place that would enable the District to absorb the additional enrollment. The Washoe County Planning Commission, upon request of the Washoe County School Board of Trustees, may waive this finding.
- j. Any existing development in the Southwest Truckee Meadows planning area, the South Valleys planning area, the Forest planning area, or the Southeast Truckee Meadows planning area which is subject to the conditions of a special use permit will not experience undue hardship in its ability to continue to comply with the conditions of the special use permit or otherwise to continue operation of its permitted activities.

<u>Staff Comment</u>: The proposed change to the regulatory zoning PR will not result in an intensification of the property. The golf course and related facilities are established uses and the regulatory zone amendment is needed to support existing uses and future enhancements to the property in keeping with the existing golf course operations. There are adequate services, as discussed in the staff report and staff, along with reviewing agencies do not see the need for any further study or analysis.

Desired Pattern of Growth

According to the Southwest Truckee Meadows Area Plan it is anticipated that the "recreational opportunities, make the area an attractive place in which to work and live". The proposed PR zoning will provide and encourage recreational opportunities in the area.

Compatible Land Uses

In determining compatibility with surrounding land uses, staff reviewed the Land Use Compatibility Matrix with the proposed Regulatory Zone. The compatibility matrix is found in the Land Use and Transportation Element in Volume One of the Washoe County Master Plan. The compatibility between the proposed and existing adjacent regulatory zones is captured in the table below.

Compatibility Rating of Proposed Regulatory Zone with

Existing Regulatory Zones on Adjacent Parcels

Proposed Regulatory Zone	Existing Adjacent Regulatory Zone	Compatibility Rating
Parks & Recreation (PR)	High Density Rural (HDR) (located to the north, south and west)	High
	Low Density Suburban (LDS) (located to the east)	High

High Compatibility: Little or no screening or buffering necessary. Medium Compatibility: Some screening and buffering necessary. Low Compatibility: Significant screening and buffering necessary.

Availability of Facilities

The site is already developed and has the necessary and adequate transportation, recreation, utility, and other facilities to accommodate the uses and densities proposed by this amendment. The applicant has indicated that the regulatory zone amendment will not impact the traffic and a traffic study is not anticipated to being needed. The area was originally designed for a development with a commercial center, along with the golf course and club. The current roadways have been built to the original roadway requirements, which will provide the traffic needs for the proposed change.

South Truckee Meadows/Washoe Valley Citizen Advisory Board (CAB)

The proposed amendment was submitted to the South Truckee Meadows/Washoe Valley Citizen Advisory Board (CAB) and was discussed during the January 3, 2019 meeting. The discussion was in support of the request and the benefits for the community and the area. The CAB voted unanimously in favor of the request (See Exhibit E for the CAB minutes).

Public Notice

Notice for Regulatory Zone amendments must be given in accordance with the provisions of Nevada Revised Statutes 278.260, as amended.

Owners of all real property to be noticed are owners identified on the latest County Assessor's ownership maps and records. Such notice is complied with when notice is sent to the last known addresses of such real property owners as identified in the latest County Assessor's records. Any person who attends the public hearing is considered to be legally noticed unless those persons can provide evidence that they were not notified according to the provisions of Section 110.821.20 of the Washoe County Development Code.

A minimum of 30 property owners within 750 feet of the area to which the proposed amendment pertains must be noticed by mail at least 10 days before the public hearing date. Notice must also be given in a newspaper of general circulation within Washoe County at least 10 days before the public hearing date.

Noticing for this proposal: 389 property owners within 750 feet of the subject parcel(s) were noticed by mail not less than 10 days before today's public hearing. (See Noticing Map as Exhibit C)

Agency Comments

The proposed amendment was submitted to the following agencies for review and comment.

- State of Nevada
 - o Environmental Protection
 - Division of Forestry, Endangered Species
 - Division of Parks
 - Division of Water Resources
 - o Department of Wildlife
- Washoe County Community Services Department
 - Engineering and Capital Projects
 - o Traffic
 - o Parks and Open Space
 - Planning and Building
 - o Water Rights
- Washoe County Health District
 - o Environmental Health Services
 - Air Quality
- Truckee Meadows Fire Protection District
- Regional Transportation Commission
- Washoe-Storey Conservation District

Comments were received from: Washoe County Engineering and Capital Projects, Parks and Open Space and Water Management, Truckee Meadows Fire Protection District and State of Nevada Division of Water Resources. (See Exhibit D)

Staff Comment on Required Findings

WCC Section 110.821.15 of Article 821, Amendment of Regulatory Zone, requires that all of the following findings be made to the satisfaction of the Washoe County Planning Commission before recommending adoption to the Board of County Commissioners. Staff has completed an analysis of the Regulatory Zone Amendment application and has determined that the proposal is in compliance with the required findings as follows.

- 1. <u>Consistency with Master Plan.</u> The proposed amendment is in substantial compliance with the policies and action programs of the Master Plan and the Regulatory Zone Map.
 - <u>Staff Comment:</u> The proposed amendment does not conflict with the policies and action programs of the Master Plan as detailed in this staff report.
- 2. <u>Compatible Land Uses.</u> The proposed amendment will provide for land uses compatible with (existing or planned) adjacent land uses, and will not adversely impact the public health, safety or welfare.
 - <u>Staff Comment:</u> The proposed amendment creates a regulatory zone that is compatible with adjacent regulatory zones and existing uses. The proposed amendment conforms to all applicable policies of the Southwest Truckee Meadows Area Plan and the Washoe County Master Plan as described earlier in this report. The proposed amendment will not result in a change of the uses to the property and will not conflict with the public's health, safety or welfare.

- 3. Response to Change Conditions; more desirable use. The proposed amendment responds to changed conditions or further studies that have occurred since the plan was adopted by the Board of County Commissioners, and the requested amendment represents a more desirable utilization of land.
 - <u>Staff Comment:</u> This proposal supports the Arrowcreek Wildland Transition Character Management Area (AWTCMA) and will bring the existing uses into conformance with the regulatory zoning.
- 4. <u>Availability of Facilities.</u> There are or are planned to be adequate transportation, recreation, utility, and other facilities to accommodate the uses and densities permitted by the proposed amendment.
 - <u>Staff Comment:</u> All needed facilities are present or are planned to be provided by the applicant.
- 5. <u>No Adverse Effects.</u> The proposed amendment will not adversely effect the implementation of the policies and action programs of the Washoe County Master Plan.
 - <u>Staff Comment:</u> The proposed amendment will not impact the implementation of the policies and action programs of the Washoe County Master Plan.
- 6. <u>Desired Pattern of Growth.</u> The proposed amendment will promote the desired pattern for the orderly physical growth of the County and guides development of the County based on the projected population growth with the least amount of natural resource impairment and the efficient expenditure of funds for public services.
 - <u>Staff Comment:</u> The proposed amendment will promote the desired pattern for the orderly physical growth of the County and guides development of the County.
- 7. <u>Effect on a Military Installation when a Military Installation is required to be noticed.</u> The proposed amendment will not affect the location, purpose and mission of a military installation.
 - <u>Staff Comment:</u> There are no military installations within the required noticing area; therefore this finding does not have to be made.

Recommendation

Those agencies which reviewed the application provided commentary in support of approval of the proposed amendment. Therefore, after a thorough analysis and review, it is recommended that the proposed Regulatory Zone Amendment be recommended for adoption to the Board of County Commissioners. The following motion is provided for your consideration:

- (1) Recommend adoption of an amendment to the Southwest Regulatory Zone Map changing from High Density Rural (HDR) on ±140.12 acres and Low Density Suburban (LDS) on ±8.94 acres to Park and Recreation (PR) on ±149.06 acres (APN: 085-122-03).
- (2) Approve a resolution adopting an amendment to the Southwest Regulatory Zone Map.
- (3) Direct staff to forward the amendment to the Board of County Commissioners. These approvals include administrative changes with a revised map series including an updated parcel base and updated applicable text.
- (4) Authorize the Chair to sign Resolution Number 19-06 on behalf of the Planning Commission.

Possible Motion for Regulatory Zone Amendment

I move that after giving reasoned consideration to the information contained in the staff report and information received during the public hearing, the Washoe County Planning Commission recommends adoption of the proposed Regulatory Zone Amendment Case Number WRZA18-0009 having made all of the following findings in accordance with Washoe County Development Code Section 110.821.15(d). I further move to certify the resolution and the proposed Regulatory Zone Amendment in WRZA18-0009 as set forth in this staff report for submission to the Washoe County Board of County Commissioners and authorize the chair to sign the resolution on behalf of the Planning Commission.

- 1. <u>Consistency with Master Plan</u>. The proposed amendment is in substantial compliance with the policies and action programs of the Master Plan.
- 2. <u>Compatible Land Uses</u>. The proposed amendment will not result in land uses which are incompatible with (existing or planned) adjacent land uses, and will not adversely impact the public health, safety or welfare.
- 3. <u>Response to Change Conditions; more desirable use</u>. The proposed amendment identifies and responds to changed conditions or further studies that have occurred since the plan was adopted by the Board of County Commissioners, and the requested amendment represents a more desirable utilization of land.
- 4. <u>Availability of Facilities</u>. There are or are planned to be adequate transportation, recreation, utility and other facilities to accommodate the uses and densities permitted by the proposed amendment.
- 5. <u>No Adverse Effects</u>. The proposed amendment will not adversely affect the implementation of the policies and action programs of the Washoe County Master Plan.
- 6. <u>Desired Pattern of Growth</u>. The proposed amendment will promote the desired pattern for the orderly physical growth of the County and guides development of the County based on the projected population growth with the least amount of natural resource impairment and the efficient expenditure of funds for public services.

Appeal Process

Planning Commission action will be effective 10 calendar days after the written decision is filed with the Secretary to the Planning Commission and mailed to the original applicant, unless the action is appealed to the Washoe County Board of County Commissioners, in which case the outcome of the appeal shall be determined by the Washoe County Board of County Commissioners. Any appeal must be filed in writing with the Planning and Building Division within 10 calendar days after the written decision is filed with the Secretary to the Planning Commission and mailed to the original applicant.

Applicant/Owner: Lucky Star Golf, LLC

2905 E. Arrowcreek Pkwy.

Reno, NV 89511

Email: rconrad@raycoassociates.com

iconrad@geninfo.com

Washoe County Planning Commission

Representatives: CFA

Attn: David Snelgrove 1150 Corporate Blvd. Reno, NV 89502

Email: <u>dsnelgrove@cfareno.com</u>

Regulatory Zone Amendment Case Number WRZA18-0009

Page 13 of 13

Staff Report Date: January 10, 2019



RESOLUTION OF THE WASHOE COUNTY PLANNING COMMISSION

RECOMMENDING ADOPTION OF REGULATORY ZONE AMENDMENT CASE NUMBER WRZA18-0009 AND THE AMENDED SOUTHWEST AREA PLAN REGULATORY ZONE MAP

Resolution Number 19-06

Whereas Regulatory Zone Amendment Case Number WRZA18-0009 came before the Washoe County Planning Commission for a duly noticed public hearing on February 5, 2019; and

Whereas the Washoe County Planning Commission heard public comment and input from staff regarding the proposed Regulatory Zone Amendment; and

Whereas the Washoe County Planning Commission has given reasoned consideration to the information it has received regarding the proposed Regulatory Zone Amendment; and

Whereas the Washoe County Planning Commission has made the findings necessary to support adoption of this proposed Regulatory Zone Amendment as set forth in NRS Chapter 278 and Washoe County Code Chapter 110, Article 821, Amendment of Regulatory Zone; and

Whereas, pursuant to Washoe County Code Section 110.821.15(d), in making this recommendation, the Washoe County Planning Commission finds as follows concerning this proposed Regulatory Zone Amendment:

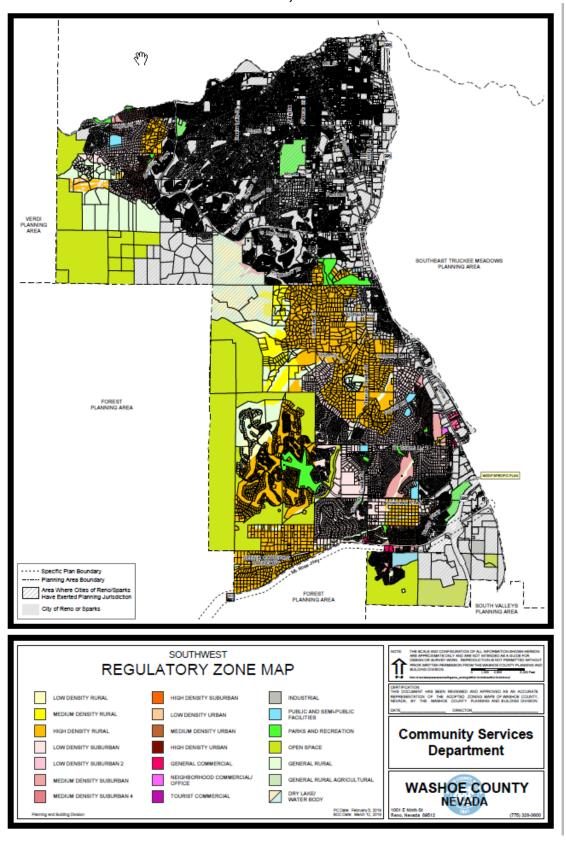
- 1. <u>Consistency with Master Plan.</u> The proposed amendment is in substantial compliance with the policies and action programs of the Master Plan;
- 2. <u>Compatible Land Uses.</u> The proposed amendment will provide for land uses compatible with (existing or planned) adjacent land uses, and will not adversely impact the public health, safety or welfare;
- 3. Response to Change Conditions; more desirable use. The proposed amendment responds to changed conditions or further studies that have occurred since the plan was adopted by the Board of County Commissioners, and the requested amendment represents a more desirable utilization of land:
- 4. <u>Availability of Facilities.</u> There are or are planned to be adequate transportation, recreation, utility, and other facilities to accommodate the uses and densities permitted by the proposed amendment;
- No Adverse Effects. The proposed amendment will not adversely effect the implementation of the policies and action programs of the Washoe County Master Plan;

- 6. <u>Desired Pattern of Growth.</u> The proposed amendment will promote the desired pattern for the orderly physical growth of the County and guides development of the County based on the projected population growth with the least amount of natural resource impairment and the efficient expenditure of funds for public services; and
- 7. Effect on a Military Installation When a Military Installation is Required to be Noticed. The proposed amendment will not affect the location, purpose and mission of a military installation.

Now, therefore, be it resolved that the Washoe County Planning Commission does hereby recommend adoption of Regulatory Zone Amendment Case Number WRZA18-0009 and the amended Southwest Area Plan Regulatory Zone Map included as Exhibit A to this resolution to the Washoe County Board of County Commissioners.

ADOPTED on February 5, 2019	
	WASHOE COUNTY PLANNING COMMISSION
ATTEST:	
Trevor Lloyd, Secretary	Sarah Chvilicek, Chair
Attachment: Exhibit A – Southwest Area	a Plan Regulatory Zone Map

Exhibit A, WRZA18-0009



THE CLUB AT ARROWCREEK (APN 152-021-03) REGULATORY ZONE AMENDMENT

PREPARED FOR

LUCKY STAR GOLF

PREPARED BY:

CFA, Inc. 1150 CORPORATE BOULEVARD RENO, NV 89502 (775) 856-1150



DECEMBER 17, 2018

PROJECT: 88-004.79

Project Narrative - Table of Contents

Project Narrative	1
Property Location/Site Area	1
The Club at ArrowCreek – Overview	1
Existing Master Plan	3
Existing and Proposed Zoning	5
Traffic	5
FEMA Review	5
Project Request	5
Regulatory Zone Amendment Findings	8
Appendices	
Washoe County Dev.& Regulatory Zone Amendment App Forms	A
Reduced Regulatory Zone Amendment Exhibit	В
Project Exhibits & Supporting Information	C
Assessors Information for 152-021-03	
Vesting Deed with Legal Description	
Proof of Property Tax Payment	
Map Pocket	
Full Size Regulatory Zone Amendment Map	

Project Narrative

Property Location/Site Area

The Club at ArrowCreek is located at 2905 E. Arrowcreek Parkway, approximately 3,000 feet north of the ArrowCreek Guard House entry to the gated community. The parcel that is associated with this regulatory zone amendment request contains 149.06+/- acres (APN 152-021-03). The uses currently contained on the subject parcel are golf course holes, tee boxes and fairways, golf practice areas, a clubhouse, parking lot and associated structures with the operation of the golf course. The parcel is bound by single family residences and various roads that were designed within the Arrowcreek master planned community (of which the golf course is part of). A vicinity map is provided in the following page that shows the parcel location associated with this application.

The Club at ArrowCreek – Overview

The Club at ArrowCreek is located within the ArrowCreek Master Planned Community at the western end of ArrowCreek Parkway in Southwest Reno. The ArrowCreek community was originally approved under the name Southwest Pointe in 1999 and was initially designed and approved to have 1,090 single family lots, two 18-hole golf courses with a minimum 15,000 s.f. clubhouse and a 20,000 s.f. shopping center. The shopping center was never constructed and was substituted for by a resident's center, which operates at a much lower level of intensity than the 20,000 s.f. shopping center would have.

The Club at ArrowCreek is a member's only facility that offers golf on two 18-hole courses, dining/food service and member facilities for parties, gatherings and special occasions, and social and recreational groups. The Club at ArrowCreek was purchased out of bankruptcy in 2015 by a group of ArrowCreek residents who were passionate about seeing the golf course and facilities maintained and successful. To accomplish this, the current owners of the Club at ArrowCreek, Lucky Star Golf, LLC have commenced on a renovation and upgrade plan to provide greater value and offerings to club members in effort to grow membership to a sustainable level.

The first step in the renovation/improvements came in the form of a special use permit for improvement to the backyard grounds, which included a pool addition, improvement to the golf practice areas and outdoor amenities and outdoor recreational offerings. The improvements approved through that special use permit commenced construction in November of 2018.

TCAC has plans for expansion of the clubhouse facility that include indoor recreational facilities in the form of a fitness area and indoor pickleball building offering 4 courts. Additionally, an events area for weddings and meetings is planned along with expansion of the existing uses that have been operating at the TCAC for over 20 years. These improvements will be addressed through a special use permit application that is intended to follow this regulatory zone amendment request in processing order.

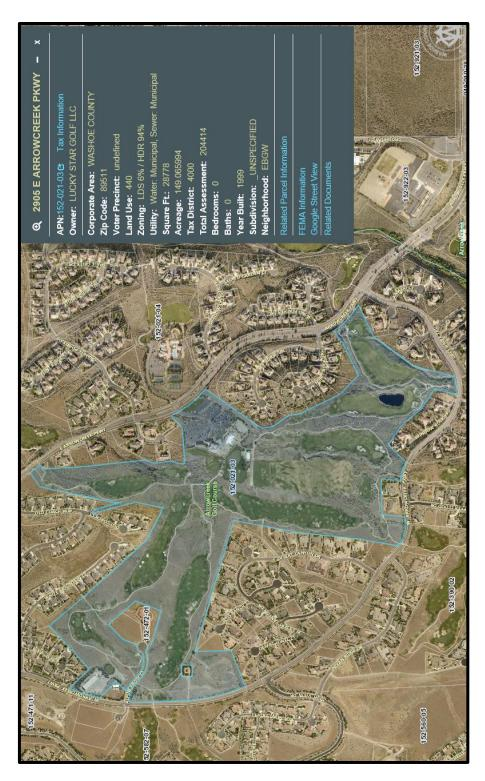


Figure 1 – Vicinity Map

Washoe County staff identified that some of the uses that are planned within the clubhouse expansion plans would not be allowed within the current zoning designation that covers the property (HDR and LDS – High Density Rural and Low Density Suburban). As such, it was recommended that a change to the regulatory zoning to PR (Parks and Recreation) be requested as this regulatory zone better fits the activities that are currently existing and that are planned with the expansion.

This application request is made to bring the zoning designation into conformance with the actual existing uses and proposed uses on the subject parcel.

Existing Master Plan

The Southwest Truckee Meadows Area Plan (SWTMAP) identifies the subject parcel to have two master plan designation: Rural Residential (RR) and Suburban Residential (SR). The RR designation is contained on 94% of the parcel while the SR designation exists on 6% of the parcel. The parcel is contained entirely within the Arrowcreek master planned community and is located within the Arrowcreek Wildland Transition Suburban Character Management Area (AWTSCMA). Per policy SW.1.4 of the SWTMAP, the following Washoe County zoning designations area considered to be in conformance with the AWTSCMA.

- General Rural (GR One unit per 40 acres)
- Low Density Rural (LDR One unit per 10 acres)
- Medium Density Rural (MDR One unit per 5 acres)
- Low Density Suburban (LDS One unit per 1 acre)
- Public/Semi-public Facilities (PSP).
- Parks and Recreation (PR)
- Open Space (OS)
- High Density Rural (HDR) Limited to the areas designated HDR as of the effective date of this plan.

An exhibit showing the existing Washoe County Master Plan designations on the subject parcel and surrounding properties is provided on the following page.

The Club at Arrowcreek Current Master Plan

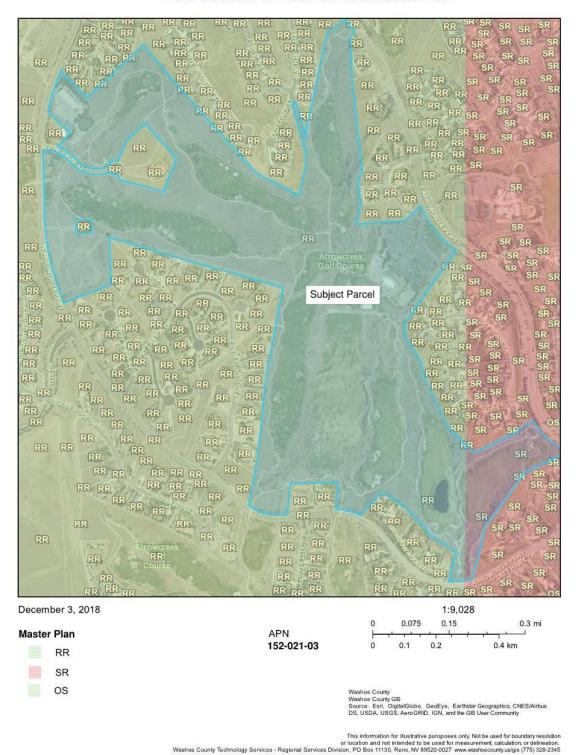


Figure 2: Washoe County Master Plan

Existing and Proposed Zoning

The subject parcel is currently split zoned. The two zoning designations on the property are HDR and LDS. The HDR designation exists on 94% of the parcel while the LDS designation exists on 6%. Both existing zoning designations are in conformance with the Washoe County Master Plan. An existing zoning exhibit is provided on 6 of this Project Narrative.

Traffic

All traffic is served by private streets within the Arrowcreek community that connect to Arrowcreek Parkway, which transitions to a publicly maintained roadway at the gatehouse/entry to the Arrowcreek Community.

This proposed Regulatory Zone Amendment will have no impact on traffic. As such, it is foreseen that no traffic study is needed with the requested change of zoning from HDR and LDS to PR. However, a traffic letter analyzing ADT and peak hour traffic that were previously approved with the Arrowcreek (AKA Southwest Pointe) master planned community. The previously approved traffic report calculated 36 holes of golf, inclusive of a clubhouse and a 20,000 square foot (s.f.) shopping center. These uses provided a cumulative ADT of 4,106 and 359 PM peak hour trips.

FEMA Review

The subject parcel is located outside of any flood hazard zones, as indicated by FEMA mapping. A copy of the Washoe County GIS Mapping showing the FEMA flood zones and information is provided in Appendix C with this application.

Project Request

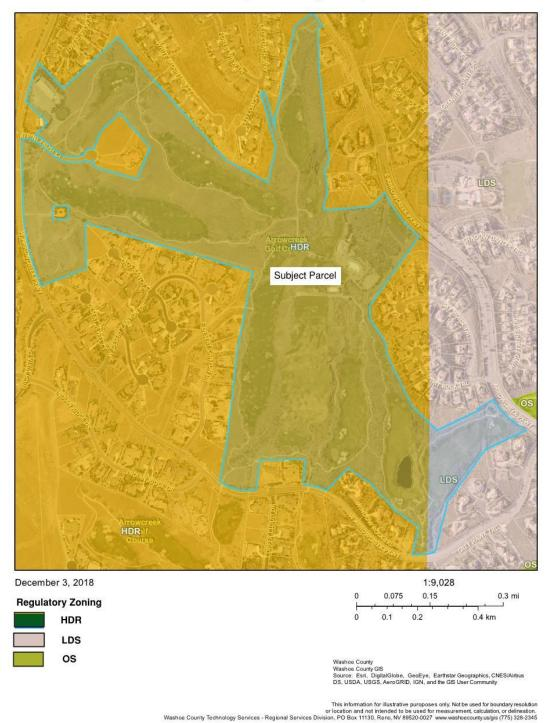
It is requested that the zoning be changed to PR as it is a better fit to the actual use of the existing clubhouse. This regulatory zone amendment requests a change from HDR on 94% and LDS on 6% of the parcel to PR on 100% of the subject parcel.

The PR designation provides a better fit for the existing and future uses on the subject parcel. The future anticipated clubhouse expansion includes an indoor workout area, indoor pickleball and events (weddings and gatherings) on the parcel and located at the clubhouse, and are allowed with additional review under the PR zone. As such, a special use permit and administrative permit request will be reviewed to address these uses should the requested regulatory zone amendment be approved.

As defined by the Washoe County Development Code, Section 110.106.15(o), the Parks and Recreation Regulatory Zone is intended for,

"...parks, golf courses, ski resorts and other active and passive recreational areas. This category includes uses developed either by public or private capital which may be public or may be restricted, as in the case of private clubs. There is no minimum lot area for this regulatory zone."

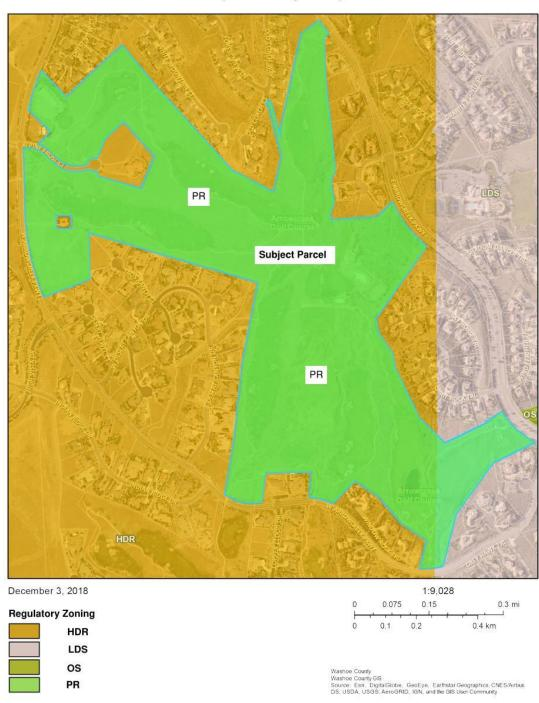
A proposed zoning exhibit is provided on page 7 of this Project Narrative.



The Club at Arrowcreek Requested Regulatory Zone Amendment

Figure 3: Washoe County Existing Regulatory Zoning

This information for illustrative puroposes only. Not be used for boundary resolution



The Club at Arrowcreek Requested Regulatory Zone Amendment

Figure 4: Washoe County Proposed Regulatory Zoning

Regulatory Zone Amendment Findings

The following findings are required to be made for the approval of a regulatory zone amendment per Article 821 of the Washoe County Development Code.

(1) Consistency with Master Plan. The proposed amendment is in substantial compliance with the policies and action programs of the Master Plan.

The requested regulatory zone amendment is intended to bring the subject parcel into better conformance with many of the current uses on the site and will allow for the proposed future uses such as the addition of indoor sports and recreation, and events and gatherings at the clubhouse.

Most of the policies and action programs contained within the SWTMAP are specific to project design, rather than zoning. However, as noted in the Master Plan section of this Project Narrative, the proposed zoning of PR is in conformance with policy SW.1.4 of the SWTMAP.

(2) Compatible Land Uses. The proposed amendment will provide for land uses compatible with (existing or planned) adjacent land uses, and will not adversely impact the public health, safety or welfare.

The change of the zoning to PR is not anticipated to have an adverse impact to the surrounding properties relative to public health, safety or welfare. The uses that have been ongoing will remain the same and future additional uses that are anticipated will be proposed and reviewed through a separate special use permit.

(3) Response to Change Conditions; more desirable use. The proposed amendment responds to changed conditions or further studies that have occurred since the plan was adopted by the Board of County Commissioners, and the requested amendment represents a more desirable utilization of land.

The requested zoning amendment will formally allow existing uses to continue by-right instead of being considered existing-non-conforming uses.

(4) Availability of Facilities. There are or are planned to be adequate transportation, recreation, utility, and other facilities to accommodate the uses and densities permitted by the proposed amendment.

The requested zoning amendment will not have an adverse effect upon existing facilities. The golf course and clubhouse have existed as part of the Arrowcreek master planned community for over 20 years and the overall recreational targeted use of the facility and property is not proposed to change.

(5) No Adverse Effects. The proposed amendment will not adversely affect the implementation of the policies and action programs of the Washoe County Master Plan.

The Arrowcreek Master Planned Community, inclusive of the golf course and clubhouse facility was reviewed and approved under the Washoe County Master Plan goals, policies and action plans. The overall form and recreational and leisure offerings on the subject parcel are not anticipated to change. The plan is to provide additional opportunities and improvement to the club to the benefit of the members and to help

THE CLUB AT ARROWCREEK (APN 152-021-03)

REGULATORY ZONE AMENDMENT

bring the overall Club to financial viability. As such, the requested amendment will not affect the policies and programs of the Master Plan.

(6) Desired Pattern of Growth. The proposed amendment will promote the desired pattern for the orderly physical growth of the County and guides development of the County based on the projected population growth with the least amount of natural resource impairment and the efficient expenditure of funds for public services.

The proposed amendment will not affect the desired pattern of growth as the subject property and surrounding community area already predominately fully built-out.

(7) Effect on a Military Installation When a Military Installation is Required to be Noticed. The proposed amendment will not affect the location, purpose and mission of a military installation.

Not Applicable

APPENDIX A

Washoe County Development Application

Your entire application is a public record. If you have a concern about releasing personal information, please contact Planning and Building staff at 775.328.6100.

Project Information	S	taff Assigned Case No.:		
Project Name: The Club at ArrowCreek (APN 152-021-03) - Regulatory Zone Amendment				
		ng the existing clubhouse a Vashoe County Developmer		
Project Address: 2905 E. Arrowo	creek Parkway			
Project Area (acres or square fee	et): 149.06+/- Ac			
Project Location (with point of re	ference to major cross	streets AND area locator):		
Approximately 2,300 feet	NW of E. Arrowo	reek Pkwy. and W. Arrowo	creek Pkwy.	
Assessor's Parcel No.(s):	Parcel Acreage:	Assessor's Parcel No.(s):	Parcel Acreage:	
152-021-03	149.06+/- Ac			
Section(s)/Township/Range:po	rtions of sections 23 8	24 T.18N, R19E		
Indicate any previous Washo Case No.(s). DA9-1-93, SP		s associated with this applicat P18-00016	ion:	
	· · · · · · · · · · · · · · · · · · ·	additional sheets if necess	ary)	
Property Owner:		Professional Consultant:		
Name: Lucky Star Golf, LLC		Name: CFA, Inc.		
Address: 2905 E. Arrowcreek Pkwy, Reno, Nevada 89511		Address: 1150 Corporate Boulev	vard	
Reno, NV Zip: 89511		Reno, Nevada 89502	Zip:	
Phone: Fax:		Phone: 775-856-7073	Fax:	
Email: rconrad@raycoassociates.com	n jconrad@geninfo.com	Email: dsnelgrove@cfareno.com	1	
Cell:	Other:	Cell: 775-737-8910	Other:	
Contact Person: Raymond and	Jeanne Conrad	Contact Person: R. David Snel	grove, AICP	
Applicant/Developer:		Other Persons to be Contacted:		
Name: Lucky Star Golf, LLC		Name: Gary W. Pestello		
Address: Same as above		Address: 10198 Via Verona		
Zip:		Reno, NV	Zip: 89511	
Phone: Fax:		Phone:	Fax:	
Email:		Email: gwpestello@icloud.com		
Cell:	Other:	Cell: 775 815 1941	Other:	
Contact Person:		Contact Person:		
	For Office	Use Only		
Date Received:	Initial:	Planning Area:		
County Commission District:		Master Plan Designation(s):		
CAB(s):		Regulatory Zoning(s):		

Property Owner Affidavit

Appl	licant Name:	Lucky Star Golf, LLC	
require applica	ments of the Wa	shoe County Developr	ittal does not guarantee the application complies with all ment Code, the Washoe County Master Plan or the coning, or that the application is deemed complete and
	OF NEVADA)	
Ra	aymond Conrad a	and Jeanne Conrad	
'		(pleas	e print name)
applica informa	ition as listed belo ation herewith subm dief. I understand	w and that the foregoinitted are in all respects	e owner* of the property or properties involved in this ng statements and answers herein contained and the complete, true, and correct to the best of my knowledge guarantee can be given by members of Planning and
(A	separate Affidav	it must be provided by	each property owner named in the title report.)
Assess	or Parcel Number(s):	
			Raymond Conrad, Manager Jeanne Conrad, Manager Signed Signed Address 2905 E. Arrowcreek Pkwy, Reno, Nevada 89511
John Notary	late: Nevad hunty: Washi ibed and sworn day of <u>Pecenn</u> Ma Pack Public in and for sa nmission expires:	by 3018.	(Notary Stamp) LORNA PARKHURST Notary Public - State of Nevada Appointment Recorded in Washoe County No: 18-1273-2 - Expires January 7, 2022
*Owner	refers to the follow Owner	ving: (Please mark appr	ropriate box.)
	Corporate Officer/	Partner (Provide copy o	f record document indicating authority to sign.)
	Power of Attorney	(Provide copy of Power	of Attorney.)
	Owner Agent (Pro	vide notarized letter fror	m property owner giving legal authority to agent.)
	Property Agent (P	ovide copy of record do	ocument indicating authority to sign.)
	Letter from Govern	nment Agency with Stev	vardship

LUCKY STAR GOLF LLC

Business Entity	/ Information			
Sta ²	tus: Active	File D	ate: 6/6/	/2018
Ту	Foreign Limited-Liability Company	Entity Numl	ber: E02	276022018-8
Qualifying Sta	ate: DE	List of Officers D	ue: 6/30	0/2019
Managed	Ву:	Expiration D	ate:	
NV Business	ID: NV20181409930	Business License E	xp: 6/30	0/2019
Registered Age	ent Information			
Na	me: CAPITOL CORPORATE SERVICES, INC.	Addres	s 1: 202	SOUTH MINNESOTA STREET
Address	s 2:		ity: CAI	RSON CITY
St	ate: NV	Zip Co	ode: 897	703
Pho	one:	F	ax:	
Mailing Address	s 1:	Mailing Addres	s 2:	
Mailing C	City:	Mailing St	ate: NV	
Mailing Zip Co	ode:			
Agent Ty	ype: Commercial Registered Agent	t - Corporation		
Jurisdicti	ion: NEVADA	Sta	tus: Act	ive
Financial Inform	nation			
No Par Share Cou	unt: 0	Capital Amo	unt: \$ 0	
No stock records	found for this company			
Officers	_ Officers			
Manager - JEANNE C	CONRAD			
Address 1: 1	1588 N. CASEY KEY RD.	Address 2:		
City: C	OSPREY	State: F	EL.	
Zip Code: 3	34229	Country:		
Status: A	Active	Email:		
Manager - RAYMONI	D CONRAD			
Address 1: 1	1588 N. CASEY KEY RD.	Address 2:		

Actions\Ame	ndments
Action Type:	Application for Foreign Registration

City: OSPREY

Zip Code: 34229

Status: Active

State: FL

Country:

Email:

Document Number:	20180257527-89	# of Pages:	2
File Date:	6/6/2018	Effective Date:	
(No notes for this action)			
Action Type:	Initial List		
Document Number:	20180257528-90	# of Pages:	1
File Date:	6/6/2018	Effective Date:	
(No notes for this action)			
Action Type:	Merge In		
Document Number:	20180262538-27	# of Pages:	6
File Date:	6/11/2018	Effective Date:	
(No notes for this action)			

Regulatory Zone Amendment Supplemental Information

(All required information may be separately attached)

Chapter 110 of the Washoe County Code is commonly known as the Development Code. Specific references to Regulatory Zone amendments may be found in Article 821, Amendment of Regulatory Zone.

Please complete this questionnaire to ensure consistent review of your request to amend the Washoe County Zoning Map. Please provide a brief explanation to all questions answered in the affirmative.

1. Please describe the Regulatory Zone amendment request:

The zoning amendment will change 149.06+/- acres from a split zone of LDS - low density suburban (6%) and HDR - high density rural(94%) to PR - parks and recreation(100%).

This amendment is requested to bring the existing and proposed uses into conformance conformance with the Washoe County Development code. The HDR designation (as are many other residential designations) is fully appropriate for a golf course, a clubhouse and associated activities. However, some of the current uses and to be proposed uses at the clubhouse would operate as existing/non-conforming uses under the HDR zoning designation, Such uses include indoor recreation and events (weddings and other gatherings). Changing the zoning designation to PR allows for continued improvement/upgrade to the Club at ArrowCreek, and allows the club to offer a greater number of recreational and leisure activities to it's membership in an effort to help the club be financially viable.

The current Master Plan designations of RR - rural residential - and SR - suburban residential - is appropriate for the new requested zoning.

- 2. List the Following information regarding the property subject to the Regulatory Zone Amendment.
 - a. What is the location (address, assessor's parcel number or distance and direction from nearest intersection)?

The subject property is located at 2905 E. Arrowcreek Parkway. It is approximately Arrowcreek Pkwy. and W. Arrowcreek Pkwy. The APN is 152-021-03.	2,300 feet NW of E.

b. Please list the following (attach additional sheet if necessary):

APN of Parcel	Master Plan Designation	Current Zoning	Existing Acres	Proposed Zoning	Proposed Acres
152-021-03	RR	LDS	8.94+/-	PR	8.94+/-
152-021-03	RR	HDR	140.12+/-	PR	140.12+/-

c. What are the regulatory zone designations of adjacent parcels?

	Zoning	Use (residential, vacant, commercial, etc,)
North	HDR	Residential
South	HDR	Residential
East	LDS/HDR	Residential/Common Area/private street
West	HDR	Residential

3. Describe the existing conditions and uses located at the site or in the vicinity (i.e. vacant land, roadways, easements, buildings, etc.):

The parcel contains two 18 hole golf courses, golf practice facilities and a pool area (currently under construction), 21,716+/- s.f. clubhouse, parking and associated facilities and buildings. The property was graded and contoured in the late 1990's to accommodate for the golf course and associated buildings and parking lot.

Future plans (to be submitted and reviewed under a separate special use permit) will include an expansion to the clubhouse and additional recreational uses (workout area and indoor pickleball facility).

4. Describe the natural resources associated with the site under consideration. Your description should include resource characteristics such as water bodies, vegetation, topography, minerals, soils and wildlife habitat.

The site provides a manicured landscape which is suitable for a golf course. Pond and detention area have been created on the project site with original construction (20+ years ago) in benefit of the entire Arrowcreek master planned community. Vegetation consists of manicured lawn in the form of tee boxes, fairways, greens and transitional natural vegetation at the end of the defined golf holes. The topography has been contoured for use as a golf course and is varied, but generally sloped upward toward the west. The Washoe County Comprehensive Plan Conservation Element maps and Southwest Truckee Meadow Area Plan Development Constraints map show the site to have moderate geothermal potential, to be within the black bear habitat/range, contain small patches of potential wetlands areas that are currently contained within golf course landscape or natural areas and areas of slopes greater than 15% that are largely within the contoured golf course area or provided as steps to parking areas near the clubhouse.

	Yes		No					
Expl	anation:							
add the with	are are small areas of potential wetlands with ressed through the development of the golf Washoe County GIS site indicates that there in FEMA Zone X. There are faults within the elopment of the golf course and clubhouse.	course e are i	e holes no floo	s. FEN	IA mapp s on the	oing avai property	lable throu	gh rea is
	se describe whether any archaeological, his	storic,	cultura	——— ગ્રી, or s	cenic re	sources	are in the	vicinity
		1	cultura No	ـــــا, or s	cenic re	sources	are in the	vicinity
r as	ssociated with the proposed amendment:	1		al, or s	cenic re	sources	are in the	vicinity

■ Yes		□ No	
f yes, please identify	the following quantities and	documentation number	rs relative to the water rights
a. Permit #	N/A	acre-feet per year	
b. Certificate #	N/A	acre-feet per year	
c. Surface Claim #	N/A	acre-feet per year	
d. Other #	N/A	acre-feet per year	
(to be addressed u was that the prior d than the current tot Discovery Report is	nder a separate applica lemand commitments to al demand, plus the for s provided with this app	tion/special use permitthe subject property eseen expansion projection. Given this rev	(by TMWA) are greater ect. A copy of the
noted that landscap	ort did not include any o be areas are watered us ater Treatment Facility a	consideration for lands ing reclaimed effluent	on (separate application) scaping and it should be t from the South Truckee ded in a domestic water
noted that landscap Meadows Wastewa supply or demand of	oort did not include any operated as are watered us ater Treatment Facility a calculation.	consideration for lands ing reclaimed effluent and would not be inclu	on (separate application) scaping and it should be t from the South Truckee

8.	Please describe the source and timing of the water facilities necessary to serve the amendment:											
	a. System Type:											
	☐ Individual wells											
	☐ Private water	Provider:										
	Public water	Provider:	TMWA									
	b. Available:											
	■ Now	☐ 1-3 yea	rs	☐ 3-5 years	☐ 5+ years							
	-	e County Capita		nents Program project?								
	☐ Yes			No								
	Improvements Progran	d. If a public facility is proposed and is currently not listed in the Washoe County Capital Improvements Program and not available, please describe the funding mechanism for ensuring availability of water service:										
9.	What is the nature and timing of sewer services necessary to accommodate the proposed amendment? a. System Type:											
	☐ Individual septic											
	■ Public system	Provider:	Washoe Co	ounty								
	b. Available:											
	Now	☐ 1-3 yea	rs	☐ 3-5 years	☐ 5+ years							
	c. Is this part of a Washoe											
	☐ Yes			No								

d	d. If a public facility is proposed and is currently not listed in the Washoe County Capital Improvements Program and not available, please describe the funding mechanism for ensuring availability of sewer service. If a private system is proposed, please describe the system and the recommended location(s) for the proposed facility.									
	Not Applicable									
	Please identify the street na he regional freeway system	• •	near the proposed amendment that will carry traffic to							
	Will the proposed amendm eport will be required. See		or planned transportation systems? (If yes, a traffic act Report Guidelines.)							
	☐ Yes		■ No							
12. C	Community Services (providence)	led and nearest facili	ty):							
	a. Fire Station	Truckee Meadows Fi	re Station 36							
	b. Health Care Facility Saint Mary's Galena Urgent Care									
	c. Elementary School Hunsberger Elementary School (no impact to this facility)									
	c. Elementary School	Hunsberger Elementa								
	c. Elementary School d. Middle School	-								
_		Pine Middle School (ary School (no impact to this facility)							
-	d. Middle School	Pine Middle School (Galena High School (ary School (no impact to this facility) no impact to this facility)							
-	d. Middle School e. High School	Pine Middle School (I Galena High School (I Arrowcreek Residents Center (F	ary School (no impact to this facility) no impact to this facility) (no impact to this facility)							

Projects of Regional Significance Information – for Regulatory Zone Amendments

Nevada Revised Statutes 278.026 defines "Projects of Regional Significance". Regulatory Zone amendment requests for properties within the jurisdiction of the Truckee Meadows Regional Planning Commission (TMRPC) must respond to the following questions. A "Yes" answer to any of the following questions may result in the application being referred first to the Truckee Meadows Regional Planning Agency for submission as a project of regional significance. Applicants should consult with County or Regional Planning staff if uncertain about the meaning or applicability of these questions.

1.	Will the full development potential of the Regula less than 938 employees?	atory Zone amendment increase employment by not
	☐ Yes	■ No
2.	Will the full development potential of the Regul more units?	atory Zone amendment increase housing by 625 or
	☐ Yes	■ No
3.	Will the full development potential of the accommodations by 625 or more rooms?	e Regulatory Zone amendment increase hotel
	☐ Yes	■ No
4.	Will the full development potential of the Regula gallons or more per day?	atory Zone amendment increase sewage by 187,500
	☐ Yes	■ No
5.	Will the full development potential of the Regula acre-feet or more per year?	atory Zone amendment increase water usage by 625
	☐ Yes	■ No
6.	Will the full development potential of the Regularies more average daily trips?	latory Zone amendment increase traffic by 6,250 or
	☐ Yes	■ No
7.	Will the full development potential of the R population from kindergarten to 12 th grade by 32 th	egulatory Zone amendment increase the student 5 students or more?
	☐ Yes	■ No

Applicant Comments

This page can be used by the applicant to support the regulatory zone amendment request and should address, at a minimum, how one or more of the findings for an amendment is satisfied. (Please refer to Article 821 of the Washoe County Development Code for the list of Findings.)

According to Section 110.821.15 (d) Findings, in order for a recommendation for approval, all of the following findings must be made by the Commission:

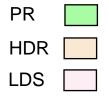
- (1) Consistency with Master Plan. The proposed amendment is in substantial compliance with the policies and action programs of the Master Plan.
- RESPONSE: The requested regulatory zone amendment is intended to bring the subject parcel into better conformance with many of the current uses on the site, and will allow for indoor sports and recreation and events and gatherings at the clubhouse with future improvements.
- (2) Compatible Land Uses. The proposed amendment will provide for land uses compatible with (existing or planned) adjacent land uses, and will not adversely impact the public health, safety or welfare. RESPONSE:The change of the zoning to PR is not anticipated to have an adverse impact to the surrounding properties relative to public health, safety or welfare. The uses that have been ongoing will remain the same and future additional uses that are anticipated will be proposed and reviewed through a separate special use permit.
- (3) Response to Change Conditions; more desirable use. The proposed amendment responds to changed conditions or further studies that have occurred since the plan was adopted by the Board of County Commissioners, and the requested amendment represents a more desirable utilization of land. RESPONSE:The requested zoning amendment will formally allow existing uses to continue by-right instead of being considered existing-non-conforming uses.
- (4) Availability of Facilities. There are or are planned to be adequate transportation, recreation, utility, and other facilities to accommodate the uses and densities permitted by the proposed amendment. RESPONSE:The requested zoning amendment will not have an adverse effect upon existing facilities. The golf course and clubhouse have existed as part of the ArrowCreek master planned community for over 20 years and the overall recreational targeted use of the facility and property is not proposed to change.
- (5) No Adverse Effects. The proposed amendment will not adversely affect the implementation of the policies and action programs of the Washoe County Master Plan.
- RESPONSE: The ArrowCreek Master Planned Community, inclusive of the golf course and clubhouse facility, was reviewed and approved under the Washoe County Master Plan goals, policies and action plans. The overall form and recreational and leisure offerings on the subject parcel are not anticipated to change. The plan is to provide additional opportunities and improvement to the club to the benefit of the members and to help bring the overall Club to financial viability. As such, the requested amendment will not affect the policies and programs of the Master Plan.
- (6) Desired Pattern of Growth. The proposed amendment will promote the desired pattern for the orderly physical growth of the County and guides development of the County based on the projected population growth with the least amount of natural resource impairment and the efficient expenditure of funds for public services.
- RESPONSE: The proposed amendment will not affect the desired pattern of growth as the subject property and surrounding community area already predominately fully built-out
- (7) Effect on a Military Installation When a Military Installation is Required to be Noticed. The proposed amendment will not affect the location, purpose and mission of a military installation. RESPONSE: Not Applicable

APPENDIX B

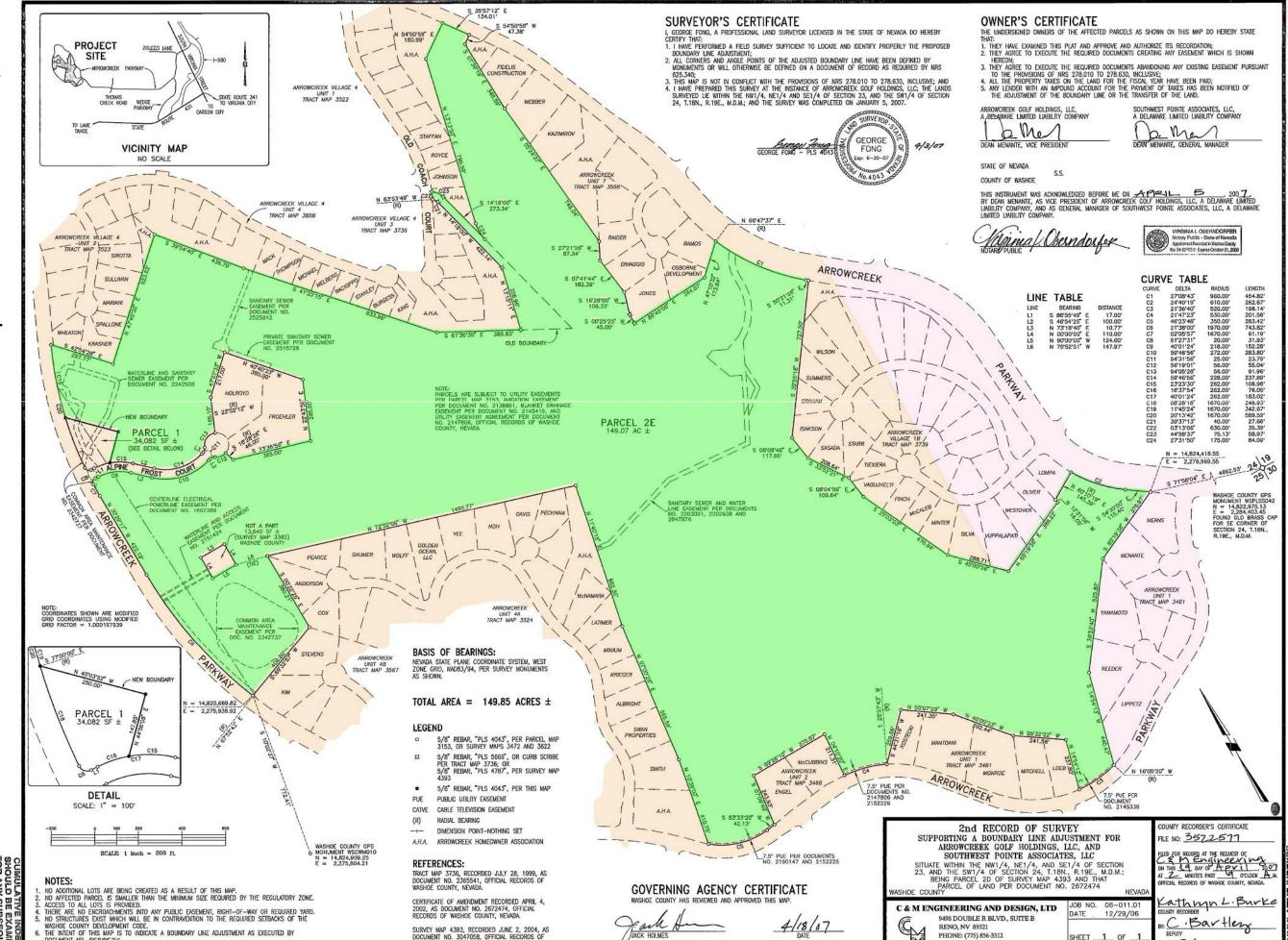
THE CLUB AT **ARROWCREEK**

REGULATORY ZONE AMENDMENT

PARCEL EXHIBIT APN 152-021-03



522577



SURVEY MAP 4393, RECORDED JUNE 2, 2004, AS DOCUMENT NO. 3047058, OFFICIAL RECORDS OF WASHOE COUNTY, NEVADA.

SHEET __1_ OF .

Record of Survey Map 4889 EXHIBITB

RENO, NV 89521 PHONE: (775) 856-3312

APPENDIX C

Assessor's Map Number 152-02 PORTIONS OF SECTIONS 14, 23 & 24 T18N - R19E STATE OF NEVADA **WASHOE COUNTY ASSESSOR'S OFFICE** Joshua G. Wilson, Assessor 152-01 1001 East Ninth Street Building D Reno, Nevada 89512 (775) 328-2231 152-82 PAR. 1 PM 3751 152-021-01 152-70 9.467 ac. PAR.5 R.S.3385 *152-78* (Street) 152-36 152-021-05 13640 sf ZOLEZZI LANE RS 3571 RS 4231 152-021-06 63.062 ac. FLOOD ZONE "A 152-47 ROCK HAVEN DR. 152-021-08 14400 sf 1 inch = 800 feet PAR. 1B RS 5334 ALPINE FROST COURT (PRIVATE ACCESS EASE.) POR. PAR. 1 PM 3667 ~20' DRAINAGE EASEMENT PAR. 1A POR PAR 4 152-021-04 20.368 ac. RS 5334 R.S.3385 **152-021-02** BOOK 049 152-021-09 152-58 POR PAR 2 PM 3153 33.42 ac. PAR. 2E 30' EMERGENCY ACCESS EASEMENT RS 4889 152-75 -EXISTING 30' WATERLINE EASEMENT 152-021-03 149.066 ac. 021 POR PAR 21 PM 3086 RS 4231 **152-021-07** 20.622 ac. *152-06* i WEST ARRO KSB 6/03/11 *152-05* area previously shown on map(s) NOTE: This map was prepared for the use of the

NOTE: This map was prepared for the use of the Washoe County Assessor for assessment and illustrative purposes only. It does not represent a survey of the premises. No liability is assumed as to the survey of the Premises. No liability is assumed as to the survey of the Premises. The premise is a survey of the premises. No liability is assumed as to the survey of the Premise is a survey of the pr

		C 14		HOE	COL	NTY	ASSI	ESSOR PR	OPER	TY DA	TA				12/14/2018			
APN: 152-02		Card 1 c		crint	ion					Ruild	ling I	nforma	tion					
(add'l)	Information & Legal Descrip 2905 E ARROWCREEK PKWY, W COUNTY 89511			•				Quality	'	Abv High	iii ig i	(Occupa Occupa	_	Country Clu	dı		
Owner 1		STAR GC				+		Storie							11,842	-		
Mail		CASEY K				\pm		Year Buil					•		ot include			
Address	_	Y FL 34					rear bane								e Conversion	1		
Rec Doc No	48287		Rec Date		3/20	18		W.A.Y	. 199	9		Finished Bsmt		0				
Prior Owner			ROWCREEK	LLC		_		Bedrooms	5 0			ι	Jnfin Bs	smt	0			
Prior Doc	45182	26				_		Full Bath	5 0				Bsmt T	ype				
Keyline Desc	RS 488	9 LT 2E				_		Half Bath	5 0			Gar Co	nv Sq F	oot	0			
Subdivision	_UNSP	ECIFIED				_		Fixture	5				al Gar A					
	Lot: 2E	Block:	Sub Map#					Fireplaces	5 0				Gar Ty	ype				
Record of Su	n (o) (M:	n: 4000	Parcel			+		Heat Type	• WA	RM/CC	OOL	[Det Gar	age	0			
Record of 3u	i vey ivid	ap. 4003	Map#				Sec	Heat Type	9			Bsm	t Gar D	oor	0			
Section:		nip: 18 ange: 19	SPC	225,	046			Ext Walls		STUD- STUCCO		Sub Floor		oor				
Tax Dist	4000 Tax Inf		Prior APN	Mult	iple		Sec	Ext Walls	STL	JD-ASH	HLAR		Fra	me	WD/STL FRAME			
Tax Cap	Use do	es not qu	ualify for Lo	v Cap, High		h	F	Roof Cove	r			Construction Mod		0				
	Cap Ap						Obs	o/Bldg Ad	i -3,7	-3,786,458			Units/B	Bldg	1			
						% Comple					U	nits/Pai	rcel	4				
						and	l Info	ormation	1									
Land Use 44	10				Zor	ing	LDS	6% / HDR	94%	Sewe	er M	unicipal	1	NBC	EBGW			
Size 14	19.066 A	cre or ~	6,493,315 S	qFt	Wa	iter	Mun	ni		Stre	et Pa	aved	NBC N	Иар	EB NBC Ma	эр		
Valua	ation Ir	nformat	ion			Sa	ales/	Transfe	r Info	rmat	ion/F	Recorde	d Docı	ume	ent			
Valuation Hi	istory	2018/19 FV	2019/20 VN	V-C	ode	DOF			Value Pr	e/Sale ice			Granto	or				Grant
Taxable Lanc	d Value	562,72	4 584,041	15\	1SVR 450		07	-03-2018	4,97	2,759	FRIE	RIENDS OF ARROWCRE		EK LLC	LUCI	KY STAF	R GOL	
	axable		O C	3N	П	440	09	-29-2015		0	FRIE	NDS OF A	ARROW	CRE	EK LLC	FRIE	NDS OF	ARRO
Improvement Value				3N	П	440	10	-16-2014		0	ASPI	EN SIERR	A LEASII	NG (CO LTD	FRIE	NDS OF	- ARRO
Taxable Total		562,72		_ 214	П	450	06	-18-2013		0	ASPI	EN SIERR	A LEASII	NG (CO LTD,	ASPE	EN SIER	RA LE
Assessed Land Value		196,95	3 204,414	3N.	П	440	06	-06-2011		0	ASPI	EN SIERR	A LEASII	NG (CO LTD,	ASPE	EN SIER	RA LE
Assessed 0 0 3MB 44		440	10	-03-2008	7,00	0,000	ARR	OWCREE	K GOLF	HOL	DINGS LLC,	ASPE	EN SIER	RA LE				
Improvement		100.05	2 204 44 4															
Total As The 2019/202 values and su	0 value		eliminary	•														
	В	uilding i	#1 Sketch								Prop	perty Ph	oto					
												-				_		

152-021-03 05/19/2016

UnSketched SubAreas GBA: 11042, P 638,

If the property sketch is not available on-line you can obtain a copy by calling (775) 328-2277 or send an email to exemptions@washoecounty.us with '**Sketch Request**' in the subject line. Please include the APN.

All parcel data on this page is for use by the Washoe County Assessor for assessment purposes only. Zoning information should be verified with the appropriate planning agency. Summary data may not be a complete representation of the parcel. All Parcels are reappraised each year. This is a true and accurate copy of the records of the Washoe County Assessor's Office as of 12/13/2018. **NOTE:** The 2019/2020 values are preliminary values and subject to change.

DOC #4828727

Page 1 of 11

07/03/2018 02:08:26 PM Electronic Recording Requested By TICOR TITLE - RENO (COMMERCIAL) Washoe County Recorder Lawrence R. Burtness Fee: \$41.00 RPTT: \$20389.30

WHEN RECORDED MAIL TO:

Lucky Star Golf LLC, a Delaware limited liability company 1588 North Casey Key Road Osprey, FL 34229

MAIL TAX STATEMENTS TO: Same As Above

Escrow No. 1801854-CD

The undersigned hereby affirms that this document submitted for recording does not contain the social security number of any person or persons. (Pursuant to NRS 239b.030)

APN No.:

152-021-03,06 & 152-850-06, 152-390-02 & 03; 152-443-22, 152-880-01, 152-582-07, 152-611-07, 152-850-06 and 152-471-11.

SPACE ABOVE FOR RECORDER'S R.P.T.T. \$ 20,389.30

USE ONLY

GRANT, BARGAIN, SALE DEED

THIS INDENTURE WITNESSETH: That

Friends of Arrowcreek, LLC, a Nevada limited liability company

FOR A VALUABLE CONSIDERATION, receipt of which is hereby acknowledged, do/does hereby Grant, Bargain, Sell and Conyey to

Lucky Star Golf LLC, a Delaware limited liability company

all that real property situated in the County of Washoe, State of Nevada, described as follows:

SEE EXHIBIT "A" ATTACHED HERETO AND BY REFERENCE MADE A PART HEREOF

Together with all and singular the tenements, hereditaments and appurtenances thereunto belonging or in anywise appertaining.

THIS SPACE INTENTIONALLY LEFT BLANK Signature and notary acknowledgement on page two.

4828727 Page 2 of 11 - 07/03/2018 02:08:26 PM

Escrow No. 1801854-CD APN No.: 152-021-03,06 & 152-850-06 Friends of Ang limited liabili Gary Manager, By: Thomas HR Gurnee Manager STATE OF NEVADA } ss: **COUNTY OF WASHOE** This instrument was acknowledged before me on, by Gary W. Pestello. **RONI L. SHAFFER** Notary Public - State of Nevada Appointment Recorded in Washoe County No: 99-36517-2 - Expires May 5, 2019 STATE OF NEVADA } ss: COUNTY OF WASHOE June 29,2018 This instrument was acknowledged before me on, by Thomas HR Gurnee. **RONI L. SHAFFER** Notary Public - State of Nevada NOTARY PUBLIC Appointment Recorded in Washoe County No: 99-36517-2 - Expires May 5, 2019 This Signature and Notary/Acknowledgement is attached to that certain Grant, Bargain, Sale Deed under escrow No. 01801854.

Escrow No. 1801854-CD

EXHIBIT A LEGAL DESCRIPTION

All that certain real property situate in the County of Washoe, State of Nevada, described as follows:

PARCEL 1:

Parcel 2E as shown on the 2nd Record of Survey Supporting a Boundary Line Adjustment for Arrowcreek Golf Holdings, LLC, and Southwest Pointe Associates, LLC, Record of Survey Map No. 4889, according to the map thereof, filed in the office of the County Recorder of Washoe County, State of Nevada, on April 19, 2007, as File No. 3522577, Official Records, being more particularly described as follows:

Beginning at the most Northerly corner of Parcel 2D as shown on that Record of Survey in Support of a Boundary Line Adjustment between Arrowcreek Golf Holdings, L.L.C., and A. Paul Regnier & Nancy A. Regnier, recorded on June 2, 2004 as Record of Survey Map 4393, Document No. 3047058, Official Records of Washoe County, Nevada, said point being on the Southwesterly line of Arrowcreek Parkway and the being the most Easterly corner of Common Area A of Arrowcreek Village 4, Unit 1, as shown on the plat thereof, recorded on April 27, 1998, as Tract Map 3522, Document No. 2203884, Official Records of Washoe County, Nevada;

```
Thence along said Southwesterly line of Arrowcreek Parkway, S 35°57'12" E, 134.01 feet;
Thence S 54°50'59" W, 47.38 feet;
Thence S 01°39'19" E, 348.59 feet;
Thence S 05°24'37" E, 748.04 feet;
Thence S 27°21'26" W, 87.34 feet;
Thence S 07°41'44" E, 182.39 feet;
Thence S 16°28'00" W, 108.33 feet;
Thence S 00°25'25" W, 45.00 feet;
Thence N 86°45'00" E, 384.07 feet;
Thence N 47°10'32" E, 173.84 feet to a point on the said Southwesterly line of Arrowcreek Parkway;
Thence along said Southwesterly line of Arrowcreek Parkway the following two (2) courses and distances;
On the arc of a non-tangent 960.00 foot radius curve to the left from a tangent bearing
S 23°12'23" E, through a central angle of 27°08'43" a distance of 454.82 feet;
S 50°21'06" E, 11.31 feet;
Thence S 35°55'18" W, 727.50 feet;
Thence S 08°08'46" E, 117.66 feet;
```

```
Thence S 35°53'18" W, V27.50 feet;
Thence S 08°08'46" E, 117.66 feet;
Thence S 33'52'21" E, 208.64 feet;
Thence S 08°04'59" E, 109.64 feet;
Thence S 25°03'03" E, 470.94 feet;
```

Thence S 45°00'56" E, 288.71 feet; Thence N 65°19'36" E, 389.22 feet; Thence N 12°31'56" W 16 05 feet:

Thence N 12°31'56" W, 16.05 feet;

Thence N 60°10'19" E, 145\39 feet to a point on the said Southwesterly line of Arrowcreek Parkway; Thence along said Southwesterly line of Arrowcreek Parkway the following two (2) courses and distances;

On the arc of a non-tangent 610.00 foot radius curve to the left from a tangent bearing

S 29°49'41" E, through a central angle of 24°40'19" a distance of 262.67 feet;

\$ 54°30'00" E, 115.46 feet;/

Thence S 65°19'36" W, 376.97 feet;

Thence S 36°53'40" W, 525.82 feet;

4828727 Page 4 of 11 - 07/03/2018 02:08:26 PM

Thence S 14°54'13" W, 440.47 feet to a point on the Northerly line of said Arrowcreek Parkway; Thence

along said Northerly line of Arrowcreek Parkway on the arc of a non-tangent 520.00 foot radius curve to the right from a tangent bearing S 73°54'40" W through a central angle of 21°36'40" a distance of 196.14 feet; Thence N 14°54'13" E, 237.80 feet; Thence N 55°32'22" W, 241.58 feet; Thence N 40°00'23" W, 292.44 feet; Thence N 55°07'29" W, 241.35 feet; Thence S 44°31'16" W, 259.66 feet to a point on the said Northerly line of Arrowcreek Parkway; Thence along said Northerly line of Arrowcreek Parkway on the arc of a non-tangent 530.00 foot radius curve to the left from a tangent bearing N 64°02'17" W through a central angle of 21°47'23" a distance of 201.56 feet; Thence N 04°10'20" E, 211.31 feet; Thence S 89°26'10" W, 375.87 feet; Thence S 07°06'49" W, 243.93 feet to a point on the said Northerly line of Arrowcreek Parkway; Thence along said Northerly line of Arrowcreek Parkway the following two (2) courses and distances: S 83°33'20" W, 42.13 feet; On the arc of a 350.00 foot radius curve to the right through a central angle of 46°23'48" a distance of 283.42 Thence N 10°39'00" E, 410.75 feet; Thence N 07°00'26" E, 665.59 feet; Thence N 11°40'15" E, 682.36 feet; Thence N 72°52'06" W, 1450.77 feet; Thence S 00°32'25" E, 380.21 feet; Thence S 69°32'57" W, 406.80 feet to a point on the Easterly line of said Arrowcreek Parkway; Thence along said Easterly line of Arrowcreek Parkway the following three (3) courses and distances: On the arc of a non-tangent 1970 foot radius curve to the right from a tangent bearing N 22°07'17" W through a central angle of 21°38'00" a distance of 743.82 feet; N 00°29'17" W, 422.19 feet; On the arc of a 1670.00 foot radius curve to the right through a central angle of 02 05'57" a distance of 61.19 feet to a point of compound curvature; Thence along the arc of a 20.00 foot radius curve to the right through a central angle of 91°27'31" a distance of 31.93 feet to a point on the Southerly line of Alpine Frost Court; Thence along said Southerly line of Alpine Frost Court the following seven (7) courses and distances: S 86°55'49" E, 17.00 feet; On the arc of a 218,00 foot radius curve to the right through a central angle of 40°01'24" a distance of 152.28 feet: S 46°54'25" E, 100.00 feet; On the arc of a 272.00 foot radius curve to the left through a central angle of 59°46'56" a distance of 283.80 N 73°18'40" E, 10.77 feet; On the arc of a 25.00 foot radius curve to the right through a central angle of 54°31'56" a distance of 23.79 feet to a point of reverse curvature; On the arc of a 56.00 foot radius curve to the left through a central angle of 56°19'01" a distance of 55.04 feet: Thence S 18°28'26" E, 46.00 feet; Thence S 73°36'56" E, 365.00 feet; Thence N 22°43'50" E, 285,00 feet; Thence N 40°40'23" W, 380.00 feet; Thence S 47°07'33" W, 217.00 feet; Thence S 22°52'12" W, 165.10 feet to a point on the Northerly line of said Alpine Frost Court; Thence along said Northerly line of Alpine Frost Court the following six (6) courses and distances: On the arc of a non-tangent 56.00 foot radius curve to the left from a tangent bearing

N 67°07'48" W through a central angle of 94°05'28" a distance of 91.96 feet to a point of reverse curvature;

4828727 Page 5 of 11 - 07/03/2018 02:08:26 PM

On the arc of a 25.00 foot radius curve to the right through a central angle of 54°31'56" a distance of 23.79 feet;

S 73°18'40" W, 10.77 feet;

On the arc of a 228.00 foot radius curve to the right through a central angle of 59°46'56" a distance of 237.89 feet;

N 46°54'25" W, 100.00 feet;

On the arc of a 262.00 foot radius curve to the left through a central angle of 23°23'30" a distance of 106.96 feet to Point "A";

Thence N 44°56'08" E, 147.85 feet:

Thence N 45°03'52" W, 250.00 feet to a point on the said Easterly line of Arrowcreek Parkway;

Thence along said Easterly line of Arrowcreek Parkway on the arc of a non-tangent 1670.00 foot radius curve to the right from a tangent bearing N 13°00'00" E through a central angle of

11°45'24" a distance of 342.67 feet:

Thence S 42°54'28" E, 297.77 feet;

Thence N 47°45'32" E, 623.62 feet;

Thence S 39°04'40" E, 436.79 feet;

Thence S 41°33'15" E, 933.96 feet;

Thence S 61°30'35" E, 385.63 feet;

Thence N 13°15'11" E, 298.96 feet;

Thence N 14°18'00" W, 422.14 feet;

Thence along the arc of a 40.00 foot radius curve to the left through a central angle of 39°37'13" a distance of 27.66 feet to a point on the Easterly line of Old Coach Court;

Thence along said Easterly line of Old Coach Court on the arc of a non-tangent 630.00 foot radius curve to the left from a tangent bearing N 26°06'11" E through a central angle of 03°13'06" a distance of 35.39 feet; Thence along the arc of a non-tangent 75.13 foot radius curve to the right from a tangent bearing S 59°19'02" E through a central angle of 44°58'37" a distance of 58.97 feet;

Thence S 14°18'00" E, 273.34 feet;

Thence along the arc of a 175.00 foot radius curve to the right from a tangent bearing

N 14°18'00" W through a central angle of 27°31'50" a distance of 84.09 feet;

Thence N 13°13'50" E, 790.59 feet;

Thence N 54°50'59" E, 180.99 feet to the point of beginning.

Excepting therefrom, that portion thereof, conveyed to Washoe County and described as Assessment District Well Site Facility – Parcel 6, by Grant, Bargain and Sale Deed, recorded November 6, 1997, in Book 5036, Page 664, as Document No. 2151423, Official Records.

APN:

152-021-03

PARCEL 2:

Parcel 2 as shown on the Record of Survey for a Parcel Map Waiver for Washoe County, Record of Survey Map No. 4231, according to the map thereof, filed in the office of the County Recorder of Washoe County, State of Nevada, on April 11, 2003, as File No. 2835808, Official Records, being more particularly described as follows:

Beginning at the most Southerly corner of Parcel 2C of Survey Map 3472, as shown on the plat thereof, recorded July 21, 1998, as Document No. 2233310, Official Records of Washoe County, Nevada;

Thence N 37°41'43" W, 429.99 feet;

Thence along the arc of a 910.00 foot radius curve to the left through a central angle of 16°48'17" a distance of 266.90 feet;

Thence N 54°30'00" W, 386.14 feet;

```
Thence along the arc of a 490.00 foot radius curve to the right through a central angle of 15°47'45" a distance
of 135.09 feet;
Thence N 72°13'40" E, 280.67 feet;
Thence S 75°35'05" E, 139.58 feet;
Thence S 24°08'23" E, 79.18 feet;
Thence S 67°48'42" E, 276.18 feet;
Thence N 07°03'37" W, 611.00 feet;
Thence N 28°22'09" E, 511.42 feet;
Thence N 05°50'19" W, 30.03 feet;
Thence N 65°50'39" W, 83.19 feet;
Thence N 01°41'08" W, 184.46 feet;
Thence N 03°23'39" E, 365.78 feet;
Thence N 05°50'19" W, 228.75 feet;
Thence N 05°47'40" E, 702.36 feet;
Thence N 43°43'23" E, 480.47 feet;
Thence N 23°35'05" E, 518.30 feet;
Thence N 30°50'29" W, 144.58 feet;
Thence S 76°10'25" W, 771.77 feet;
Thence S 85°12'55" W, 344.04 feet;
Thence N 85°16'00" W, 646.75 feet;
Thence N 64°33'50" W, 390.29 feet;
Thence S 26°27'01" W, 669.03 feet;
Thence S 74°25'39" W, 189.99 feet;
Thence N 21°49'39" W, 76.87 feet;
Thence along the arc of a 930.00 foot radius curve to the left through a central angle of 14°07'33" a distance
of 229.28 feet;
Thence N 35°57'12" W, 275.67 feet;
Thence N 54°50'59" E, 945.34 feet;
Thence N 88°55'09" E, 108.27 feet;
Thence S 00°23'33" W, 223.61 feet;
Thence N 89°32'44" E, 2637.07 feet;
Thence S 00°37'20" W, 571.56 feet;
Thence S 80°45'00" W, 304.48 feet;
Thence S 12°18'00" W, 392,00 feet;
Thence S 17°47'00" W, 700.00 feet;
Thence S 05°24'00" W, 450.00 feet;
Thence S 17°39'00" E, 345,00 feet;
Thence S 12°11'00" W, 740.00 feet;
Thence S 23°18'00" W, 495.00 feet;
Thence S 55°31'32" E, 160.00 feet;
Thence S 34°28'28" W, 200.00 feet;
Thence S 55931'32" E, 150.00 feet;
Thence S 34°28'28" W, 593.66 feet to the point of beginning.
```

Excepting therefrom, that portion thereof, conveyed to Washoe County and described as Assessment District Well Site Facility – Parcel 5, by Grant, Bargain and Sale Deed, recorded November 6, 1997, in Book 5036, Page 664, as Document No. 2151423, Official Records.

Also excepting therefrom, that portion thereof, conveyed to the County of Washoe by Deed recorded October 30, 2002, as Document No. 2755391, Official Records and more particularly described as follows:

A parcel of land situate within the West one-half of Section 24, T.18N., R.19E., M.D.M., being a portion of Parcel 2D of Survey Map 3571, as shown on the plat thereof, recorded March 1, 1999, as Document No. 2312176, Official Records of Washoe County, Nevada, more particularly described as follows:

Commencing at the Northeast corner of said Parcel 2D, said point also being the North one-quarter corner of said Section 24;

Thence along the Easterly line of said Parcel 2D the following thirteen (13) courses and distances:

S 00°37'20" W, 15.12 feet to the Point of Beginning;

S 00°37'20" W, 556.44 feet;

S 80°45'00" W, 304.48 feet;

S 12°18'00" W, 392.00 feet;

S 17°47'00" W, 700.00 feet;

S 05°24'00" W, 450.00 feet;

S 17°39'00" E, 345.00 feet;

S 12°11'00" W, 740.00 feet;

S 23°18'00" W, 495.00 feet;

S 55°31'32" E, 160.00 feet;

S 34°28'28" W, 200.00 feet;

S 55°31'32" E, 150.00 feet;

S 34°28'28" W, 593.66 feet to a point on the Northeasterly line of Arrowcreek Parkway;

Thence along said Northeasterly line, N 37°41'43" W, 189.00 feet;

Thence N 30°54'37" E, 229.74 feet;

Thence N 04°13'22" E, 425.32 feet;

Thence N 14°11'11" E, 502.84 feet;

Thence N 16°26'25" E, 609.35 feet;

Thence N 00°24'50" E, 231.69 feet;

Thence N 20°21'06" W, 291.67 feet;

Thence N 05°25'50" E, 536.03 feet;

Thence N 19°47'16" E, 953.29 feet;

Thence N 29°22'30" E, 230.09 feet;

Thence N 76°30'20" E, 238.85 feet;

Thence N 30°50'54" E, 139.40 feet; Thence N 16°30'35" W, 259.62 feet;

Thence N 89°32'44" E, 30.00 feet;

Thence along the arc of a 115.00 foot radius curve to the left through a central angle of 32°30'00" a distance of 65.23 feet;

Thence N 57°02'44" E, 6.66 feet;

Thence along the arc of a 85.00 foot radius curve to the right through a central angle of 31°29'12" a distance of 46.71 feet to the point of beginning.

APN:

152-021-06

PARCEL 3:

Parcel A and B of ARROWCREEK SUBDIVISION-UNIT 8, Tract Map No. 3827, according to the map thereof, filed in the office of the County Recorder of Washoe County, State of Nevada, on May 12, 2000 as File No. 2446804, Official Records

APN: 152-390-02 and 152-390-03

PARCEL 4:

4828727 Page 8 of 11 - 07/03/2018 02:08:26 PM

All land lying within the exterior boundaries of "Reversion to Acreage of Parcels Band C of Record of Survey Map 3925 and Parcel D1 of Record of Survey Map 3992", Reversion Parcel Map No. 4748, according to the map thereof, filed in the office of the County Recorder of Washoe County, State of Nevada, on April 19, 2007, as Document No. 3522575, Official Records.

APN: 152-443-22

PARCEL 5:

Parcel G of ARROWCREEK SUBDIVISION-UNIT 28, Tract Map No. 4433, according to the map thereof, filed in the office of the County Recorder of Washoe County, State of Nevada, on January 6, 2005, as Document No. 3153018, Official Records, Official Records, and as amended by a "CERTIFICATE OF AMENDMENT" recorded March 24, 2005, as Document No. 3187611, Official Records.

APN: 152-880-01

PARCEL 6:

Parcel 1F as shown on the Record of Survey in Support of a Boundary Line Adjustment between Arrowcreek Golf Holdings, LLC, and Southwest Pointe Associates, LLC, Record of Survey Map No. 4660, according to the map thereof, filed in the office of the County Recorder of Washoe County, State of Nevada, on December 27, 2005, as File No. 3328432, Official Records, being more particularly described as follows:

A parcel of land located within a portion of Parcel 1E of Record of Survey Map 4012, File Number 2628621, of the Official Records of Washoe County, Nevada, situated within the West Half of Section 23, Township 18 North, Range 19 East, MDM, being more particularly described as follows:

Beginning at the most Northerly corner of said Parcel 1E;

Thence along the exterior boundary of said Parcel 1E, South 57°18'18" East a distance of 150.81 feet; Thence along a tangent circular curve to the left with a radius of 364.50 feet and a central angle of 52°06'31" an arc length of 331.50 feet;

Thence North 70°35'10" East a distance of 51.25 feet;

Thence South 50°58'04" East a distance of 480.51 feet;

Thence departing said exterior boundary South 71°12'06" East a distance of 378.80 feet to a point on said exterior boundary;

Thence along said exterior boundary from a tangent which bears South 01°58'44" West, along a circular curve to the left with a radius of 1730.00 feet and a central angle of 02°28'01" an arc length of 74.49 feet;

Thence South 00°29'17" East a distance of 422.19 feet;

Thence along a tangent circular curve to the left with a radius of 2030.00 feet and a central angle of 02°55'45" an arc length of 103.78 feet;

Thence with a non-tangent line South 67°52'52" West a distance of 462.03 feet;

Thence South 38°40'25" West a distance of 477.15 feet;

Thence South 59°48'43" West a distance of 67.21 feet;

Thence South 30°45'09" West a distance of 242.20 feet;

Thence South 08°59'49" West a distance of 187.57 feet;

Thence from a tangent which bears North 70°00'56" West, along a circular curve to the right with a radius of 285.50 feet and a central angle of 25°33'06" an arc length of 127.32 feet;

Thence North 44°27'50" West a distance of 267.70 feet;

Thence along a tangent circular curve to the left with a radius of 314.50 feet and a central angle of 43°52'26" an arc length of 240.83 feet,

Thence with a non-tangent/line North 18°19'10" East a distance of 92.62 feet;

Thence North 89°58'42" East a distance of 260.00 feet;

Thence North 32°55'52" East a distance of 47.81 feet;

Thence North 44°09'04" East a distance of 56.05 feet; Thence North 50°38'57" East a distance of 86.44 feet; Thence North 44°29'42" East a distance of 139.68 feet; Thence North 38°59'52" West a distance of 66.74 feet; Thence North 25°56'40" East a distance of 58.16 feet; Thence North 49°00'38" East a distance of 63.95 feet; Thence North 48°50'09" East a distance of 87.59 feet; Thence North 33°14'27" East a distance of 115.01 feet; Thence North 45°36'44" East a distance of 34.98 feet; Thence South 47°06'04" East a distance of 52.71 feet; Thence North 51°58'55" East a distance of 102.60 feet; Thence North 49°26'32" East a distance of 80.35 feet; Thence North 48°40'58" East a distance of 124.27 feet; Thence North 40°58'28" West a distance of 194.81 feet; Thence North 57°06'25" West a distance of 156.93 feet; Thence North 49°40'40" West a distance of 100.41 feet; Thence North 51°16'28" West a distance of 138.05 feet; Thence North 66°55'26" West a distance of 113.72 feet; Thence North 52°53'25" West a distance of 72.19 feet; Thence North 36°24'57" West a distance of 34.67 feet; Thence North 04°55'58" West a distance of 53.09 feet; Thence North 55°19'41" West a distance of 104.60 feet; Thence North 24°00'11" West a distance of 93.28 feet; Thence North 01°28'09" West a distance of 73.03 feet; Thence North 39°51'20" West a distance of 123.20 feet; Thence North 44°51'32" East a distance of 103.03 feet to the Point of Beginning.

APN: 152-582-07

PARCEL 7:

Parcel D of ARROWCREEK SUBDIVISION-UNIT 26, Tract Map No. 4100, according to the map thereof, filed in the office of the County Recorder of Washoe County, State of Nevada, on June 28, 2002, as Document No. 2705678, Official Records.

APN: 152-611-07

PARCEL 8:

Parcel F2 as shown on the Record of Survey in Support of a Boundary Line Adjustment between Arrowcreek Golf Holdings, LLC, Creekside LLC, and Joseph I. and Takako I. Peters, Record of Survey Map No. 4599, according to the map thereof, filed in the office of the County Recorder of Washoe County, State of Nevada, on June 29, 2005, as File No. 3238457, Official Records, being more particularly described as follows:

A parcel of land located within a portion of Parcel F of Subdivision Tract Map 4100, File Number 2705678, of the Official Records of Washoe County, Nevada, situated within the Southeast Quarter of Section 15, and the East Half of Section 22, Township 18 North, Range 19 East, MDM, being more particularly described as follows:


Beginning at the Northeast corner of said Parcel F from which the North Quarter corner of said Section 22 bears South 88°44'21" West/a distance of 2632.84 feet;

Thence along the exterior boundary of said Parcel F South 39°43'47" West a distance of 15.11 feet; Thence South 27°35'20" West a distance of 311.29 feet;

```
Thence South 73°29'16" West a distance of 27.83 feet;
Thence South 25°27'11" West a distance of 157.22 feet;
Thence South 06°10'06" West a distance of 38.67 feet;
Thence South 27°35'20" West a distance of 716.66 feet;
Thence South 03°10'13" East a distance of 491.81 feet;
Thence South 01°35'59" East a distance of 122.47 feet;
Thence South 29°55'33" West a distance of 68.95 feet;
Thence South 07°13'34" West a distance of 437.16 feet;
Thence South 16°22'21" West a distance of 385.60 feet;
Thence South 20°08'53" West a distance of 199.89 feet;
Thence South 49°52'00" West a distance of 715.32 feet;
Thence South 13°44'29" West a distance of 130.49 feet;
Thence South 18°33'10" West a distance of 73.03 feet;
Thence North 59°49'25" West a distance of 381.66 feet;
Thence North 29°01'45" East a distance of 195.52 feet;
Thence North 35°07'27" East a distance of 862.89 feet;
Thence North 06°37'36" West a distance of 619.80 feet;
Thence North 07°54'49" East a distance of 323.22 feet;
Thence North 54°28'42" West a distance of 168.85 feet;
Thence North 26°51'47" East a distance of 107.81 feet;
Thence along a tangent circular curve to the left with a radius of 514.67 feet and a central angle of 30°35'16"
an arc length of 274.76 feet;
Thence with a non-tangent line North 86°16'31" East a distance of 188.98 feet;
Thence departing said exterior boundary North 86°16'31" East a distance of 10.20 feet;
Thence North 15°11'06" West a distance of 79.43/feet;/
Thence North 10°20'50" East a distance of 187.88 feet;
Thence North 01°50'57" East a distance of 202.26 feet;
Thence South 86°16'31" West a distance of 10.31 feet to a point on said exterior boundary; Thence along
said exterior boundary North 10°53'17" East a distance of 188.30 feet;
Thence North 40°33'02" East a distance of 259.67 feet;
Thence North 26°24'41" East a distance of 186.13 feet;
Thence North 43°07'49" East a distance of 213.62 feet;
Thence North 82°37'39" East a distance of 174.95 feet;
Thence North 59°46'59" East a distance of 60.63 feet;
Thence from a tangent which bears South 30°13'01" East, along a circular curve to the left with a radius of
852.33 feet and a central angle of 05°00'08" an arc length of 74.41 feet;
Thence South 35°13'09" East, a distance of 22.95 feet;
Thence along a tangent circular curve to the left with a radius of 282.33 feet and a central angle of 29°29'11"
an arc length of 145.30 feet;
Thence South 64°42'20" East a distance of 151.17 feet:
Thence along a tangent circular curve to the right with a radius of 1177 .67 feet and a central angle of
02°57'23" an arc length of 60.76 feet to the Point of Beginning.
APN: 152-850-06
PARCEL 9:
Parcel IH as shown on the Seventh Parcel Map for Southwest Pointe Associates, L.L.C., Parcel Map No.
4578, according to the map thereof, filed in the office of the County Recorder of Washoe County, State of
Nevada, on June 23, 2006, as Document No. 3405077, Official Records.
```

APN: 152-471-11

Document No. 4400937 is provided pursuant to the requirements of Section 6.NRS 111.312.



Bill Detail

Back to Account Detail	Change of Address	Print this Page

Washoe County Parcel Inform	nation	·					
Parcel ID	Status	Last Update					
15202103	Active	12/12/2018 2:06:30 AM					
Current Owner: SITUS: LUCKY STAR GOLF LLC 2905 E ARROWCREEK PKWY 1588 N CASEY KEY RD WASHOE COUNTY NV OSPREY, FL 34229							
Taxing District Geo CD: 4000							
Legal Description							
Township 18 Section Lot 2E Block Range 19 SubdivisionName _UNSPECIFIED							

Installments									
Period	Due Date	Tax Year	Tax	Penalty/Fee	Interest	Total Due			
INST 1	8/20/2018	2018	\$0.00	\$0.00	\$0.00	\$0.00			
INST 2	10/1/2018	2018	\$0.00	\$0.00	\$0.00	\$0.00			
INST 3	1/7/2019	2018	\$1,595.42	\$0.00	\$0.00	\$1,595.42			
INST 4	3/4/2019	2018	\$1,595.41	\$0.00	\$0.00	\$1,595.41			
	٦	Total Due:	\$3,190.83	\$0.00	\$0.00	\$3,190.83			

Tax Detail							
	Gross Tax	Credit	Net Tax				
Remediation	\$83.19	\$0.00	\$83.19				
State of Nevada	\$334.82	\$0.00	\$334.82				
Truckee Meadows Fire Dist	\$1,063.55	\$0.00	\$1,063.55				
Washoe County	\$2,740.99	\$0.00	\$2,740.99				
Washoe County Sc	\$2,242.31	\$0.00	\$2,242.31				
TRUCKEE MDWS/SUN VALLEY WATER BASIN	\$0.03	\$0.00	\$0.03				
Total Tax	\$6,464.89	\$0.00	\$6,464.89				

Payment History										
Tax Year	Bill Number	Receipt Number	Amount Paid	Last Paid						
2018	2018164961	B18.132440	\$1,595.42	10/11/2018						
2018	2018164961	B18.51036	\$1,678.64	8/17/2018						

Pay By Check

Please make checks payable to:

WASHOE COUNTY TREASURER

Mailing Address:

P.O. Box 30039 Reno, NV 89520-3039

Overnight Address:

1001 E. Ninth St., Ste D140

Reno, NV 89512-2845

Change of Address

All requests for a mailing address change must be submitted in writing, including a signature (unless using the online form).

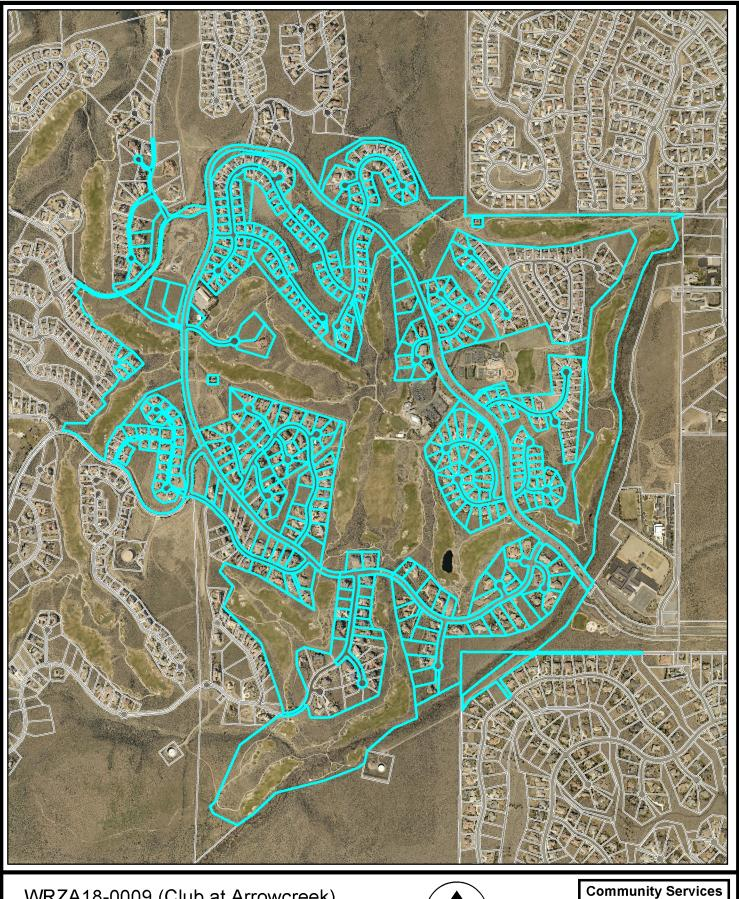
To submit your address change online <u>click here</u>

Address change requests may also be faxed to: (775) 328-2500

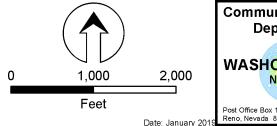
Address change requests may also be mailed to: Washoe County Treasurer P O Box 30039 Reno, NV 89520-3039

The Washoe County Treasurer's Office makes every effort to produce and publish the most current and accurate information possible. No warranties, expressed or implied, are provided for the data herein, its use, or its interpretation. If you have any questions, please contact us at (775) 328-2510 or tax@washoecounty.us

This site is best viewed using Google Chrome, Internet Explorer 11, Mozilla Firefox or Safari.



WRZA18-0009 (Club at Arrowcreek) Noticing Map 750 feet from site and 389 parcels noticed





WASHOE COUNTY

COMMUNITY SERVICES DEPARTMENT Engineering and Capital Projects

1001 EAST 9¹¹ STREET PO BOX 11130 RENO, NEVADA 89520-0027 PHONE (775) 328-3600 FAX (775) 328.3699

Date: January 2, 2019

To: Julee Olander, Planner

From: Leo Vesely, P.E., Licensed Engineer

Re: Club at Arrowcreek

Regulatory Zone Amendment WRZA18-0009

APN: 152-021-03

DRAINAGE (COUNTY CODE 110.416, 110.420, 110.421 and 110,438)

Contact Information: Leo Vesely, P.E. (775) 328-2041}

There are no Drainage and Grading related comments.

TRAFFIC AND ROADWAY (COUNTY CODE 110.436)

Contact Information: Mitch Fink (775) 328-2050

There are no Traffic related comments

UTILITIES (County Code 422 & Sewer Ordinance)

Contact Information: Tim Simpson, P.E. (775) 954-4648

There are no Utility related comments.







Case #1, WRZA18-0009

TMFPD has no comments for this action.

Case #2, WSSP.8.1

Truckee Meadows Fire Protection District (TMFPD)

1. The following conditions are requirements of the Truckee Meadows Fire Protection District, which shall be responsible for determining compliance with these conditions. Unless otherwise stated, these conditions shall be met prior to the issuance of any building or grading permit or on an ongoing basis as determined by TMFPD.

Contact Name - Don Coon, 775.326.6077, Dcoon@tmfpd.us

- a. Fire protection of the new residential subdivision shall be as required by the current adopted International Fire Code, Wildland Urban Interface Code with associated amendments and the requirements of the appropriate NFPA standard(s) to include the installation of:
 - I. Fire Apparatus Access Roads (2), in compliance with IFC Section 503 and Appendix D-106.2. Also, WUIC Section 402 subdivision requirements shall apply.
 - II. Fire Protection Water Supply shall be provided in accordance with WUIC Section 404 within 1000' of all portions of the subdivision.

From: Lowden, Joanne To: Olander, Julee

Subject: WRZA18-0009 (Club at Arrowcreek) Date: Friday, January 04, 2019 11:14:35 AM

Attachments: image001.png

image002.png image003.png image004.png image005.png

Hi Julee.

Parks has reviewed WRZA18-0009 (Club at Arrowcreek) and has no comments or conditions.

Thanks,



Joanne Lowden

Natural Resource Planner, Regional Parks and Open Space | Community Services Department jlowden@washoecounty.us | Office: 775.328.2039 | Fax: 775.328.3699 1001 East Ninth Street, Reno, NV 89512







From: Stark, Katherine

Sent: Thursday, December 20, 2018 3:42 PM

To: Holly, Dan; Giesinger, Chad; Lowden, Joanne; Behmaram, Vahid; Vesely, Leo; Simpson, Tim;

Kaneyuki, Bradley; Fink, Mitchell; Crump, Eric S

Cc: Klein, Kris; Smith, Dwayne E.; Stark, Katherine; Emerson, Kathy

Subject: December Agency Review Memo

Good afternoon,

Please find the attached Agency Review Memo with cases received in December by Washoe County Community Services Department, Planning and Building.

You've each been asked to review the applications for the items indicated below. The item descriptions and links to the applications are provided in the memo.

Please remember to send any agency review responses/comments directly to the Planner for the case, rather than replying to me.

Dan (Building) - Item 2

Chad (GIS) – Item 2

Joanne (Parks & OS) - Items 1 & 2

Vahid (Water Rights) - Items 1 & 2

Leo (Land Dev.) – Items 1 & 2

Tim (Sewer) - Item 2

Brad (Street Naming) – Item 2

Mitch (Traffic) – Item 1

Eric (Operations) – Item 2

Thank you!



Katy Stark

Office Support Specialist, Planning and Building Division | Community Services Department

krstark@washoecounty.us | Office: 775.328.3618 | Fax: 775.328.6133 1001 East Ninth Street, Bldg. A, Reno, NV 89512









WASHOE COUNTY

COMMUNITY SERVICES INTEGRITY COMMUNICATION SERVICE

P.O. Box 11130 Reno, Nevada 89520-0027 Phone: (775) 328-3600 Fax: (775) 328-3699

December 26, 2018

TO: Julee Olander, Planner, Washoe County Community Services Department Planning

and Building Division

FROM: Vahid Behmaram, Water Management Planner Coordinator, CSD

SUBJECT: Regulatory Zone Amendment Case Number WRZA18-0009 (Club at Arrowcreek)

Project description:

Adoption of an amendment to the South Valleys Regulatory Zone Map, changing the Regulatory Zone from ± 140.12 acres of High Density Rural (HDR) and ± 8.94 acres of Low Density Suburban (LDS) to ± 149.06 acres Park and Recreation (PR).

Location: 2905 E Arrowcreek Pkwy. Assessor's Parcel Number: 152-021-03

The Community Services Department (CSD) offers the following Water Rights conditions and /or comments regard these amendments:

- 1) There are no water rights comments for approvals.
- 2) Parcels are in TMWA service territory already.

BRADLEY CROWELL Director

JASON KING, P.E. State Engineer



DEPARTMENT OF CONSERVATION AND NATURAL RESOURCES DIVISION OF WATER RESOURCES

901 South Stewart Street, Suite 2002 Carson City, Nevada 89701-5250 (775) 684-2800 • Fax (775) 684-2811 http://water.nv.gov

January 2, 2019

RE: Comments on Regulatory Zone Amendment Case Number WRZA18-0009

To: Julee Olander

Washoe County Community Services Department

1001 East Ninth Street, Building A

Reno, NV 89512

Name: The Club at Arrowcreek

County: Washoe County – East Arrowcreek Parkway and West Arrowcreek Parkway

Location: A portion of Sections 14, 23, & 24, Township 18 North, Range 19, East,

MDB&M.

Plat: Tentative: One lot being on a portion of Washoe County Assessor's Parcel

Number 152-021-03.

Water Service Commitment

Allocation: Water is currently supplied by Truckee Meadows Water Authority

Owner- Lucky Star Golf, LLC

Developer: 2905 East Arrowcreek Parkway

Reno, NV 89511

Engineer: CFA, Inc.

1150 Corporate Boulevard

Reno, NV 89502

Water

Supply: Truckee Meadows Water Authority

Review Number 6679-FC January 2, 2019 Page 2 of 2

General:

There are no active water rights appurtenant to the described lands in this proposed project other than those of Truckee Meadows Water Authority. The lands of the proposed project lie within the Truckee Meadows Water Authority service area. Any water used on the described lands should be provided by an established utility or under permit issued by the State Engineer's Office.

All waters of the State belong to the public and may be appropriated for beneficial use pursuant to the provisions of Chapters 533 and 534 of the Nevada Revised Statutes (NRS), and not otherwise.

Municipal water service is subject to Truckee Meadows Water Authority rules and regulations and approval by the Office of the State Engineer regarding water quantity and availability.

Action:

Tentative approval of The Club at Arrowcreek based on continued service by Water Will Serve by Truckee Meadows Water Authority.

Best regards,

Steve Shell

Steve Shell Water Resource Specialist II



South Truckee Meadows/Washoe Valley Citizen Advisory Board

DRAFT: Approval of these draft minutes, or any changes to the draft minutes, will be reflected in writing in the next meeting minutes and/or in the minutes of any future meeting where changes to these minutes are approved by the CAB. Minutes of the regular meeting of the South Truckee Meadows/Washoe Valley Citizen Advisory Board held January 3, 2019 6:00 p.m. the South Valleys Library at 15650A Wedge Parkway, Reno, Nevada.

1. *CALL TO ORDER/ DETERMINATION OF QUORUM - Meeting was called to order at by Patricia Phillips at 6:00 p.m.

Member Present: Patricia Phillips, Kimberly Rossiter, Tom Burkhart, Shaun O'Harra. A quorum was determined.

Absent: Jim Rummings (excused), Bob Vaught (alternate, not excused).

- 2. *PLEDGE OF ALLEGIANCE Patricia Phillips led the Pledge of Allegiance.
- **3. *PUBLIC COMMENT -** No public comments were made.
- **7. DEVELOPMENT PROJECTS** The project description is provided below.
- **7.B. Regulatory Zone Amendment Case Number WRZA18-0009 (Club at Arrowcreek)** Request for community feedback, discussion and possible action to forward community and Citizen Advisory Board comments to Washoe County staff on a request to adoption of an amendment to the South Valleys Regulatory Zone Map, changing the Regulatory Zone from ±140.12 acres of High Density Rural (HDR) and ±8.94 acres of Low Density Suburban (LDS) to±149.06 acres Park and Recreation (PR).Arrow creek (for Possible Action) And

Special Use Permit Case Number WSUP18-0020 (Club at Arrowcreek – Conventions and Meeting Facilities and Grading) – Request for community feedback, discussion and possible action to forward community and Citizen Advisory Board comments to Washoe County staff on a request to allow for the use of Conventions and Meeting Facilities as part of the expansion of the Arrowcreek Club House, in accordance with Washoe County Code (WCC) Table 110.302.05.3 and for excavating more than 1,000 cubic yards of material and for an area that will exceed more than 30% slope, in accordance with WCC 100.438.35. (for Possible Action) And

Administrative Permit Case Number WADMIN18-0015 (Club at Arrowcreek – Indoor Sports and Recreation)—Request for community feedback, discussion and possible action to forward community and Citizen Advisory Board comments to Washoe County staff on a request for an Administrative Permit to allow for the use of Indoor Sports and Recreation as part of the proposed Arrowcreek Club House expansion, in accordance with Washoe County Code Table 110.302.05.3 (for Possible Action)

Applicant/Property Owner: Lucky Star Golf, LLC

- Location: 2905 E Arrowcreek Pkwy.
- Assessor's Parcel Number(s):152-021-03
- Staff: Julee Olander, Washoe County Planner; 775-328-3627 and jolander@washoecounty.us
- Reviewing Body: WRZA18-0009 tentatively scheduled for the Planning Commission on February 5, 2019; and WSUP18-0020 and WADMIN18-0015 tentatively scheduled for the Board of Adjustment on May 2, 2019.

Dave Snelgrove, CFA, applicant representative, introduced the other representatives and project:

He said they are requesting Regulatory Zone Amendment, Special Use Permit, and Administrative permit

Regular Zone Amendment: Zone change request from current HDR and LDS. Requesting to (PR) Parks & Recreation zoning – types of uses include: Golf, outdoor recreation, club house designation. Other courses in the area (Hidden Valley golf course and Washoe Golf course) are both zoned Parks & Recreation.

Special Use Permit: Requesting expansion of existing clubhouse from 21,000 sq. ft. to 40,000 sq. ft. plus construction of a 7,000 sq. ft. indoor pickleball building separate from the clubhouse. Weddings and events are proposed within expanded clubhouse facility, which requires a Special Use Permit approval. A Special Use Permit for grading is also necessary to make proposed improvements to the site.

Administrative permit: Requesting Administrative Permit to allow for indoor sports and recreation – indoor fitness area (cardio and weight room, spin and yoga rooms).

Mr. Snelgrove showed a map of the properties that will be re-zoned off of Arrow Creek Parkway where the clubhouse is located.

Mr. Snelgrove spoke about the club house at ArrowCreek facts – two full golf courses; filed bankruptcy in 2014; Friends of ArrowCreek purchased it out of bankruptcy, then purchased by Lucky Star Golf; business model was just golf but not sustainable. The current plan is to expand club offering to include additional recreation to include indoor fitness and weddings. It's currently members' only. PR zoning would allow outside events to happen. Mr. Snelgrove spoke about other golf courses that had closed such as D'Andrea Golf Course. Just last month Old Greenwood Golf Course was planning to close.

Mr. Snelgrove reviewed the map of existing clubhouse and club renovation with pool and golf practice facilities for the SUP & Administrative Permit. He showed images of existing current clubhouse sloped roof. He showed the expansion areas for fitness area on south western side. South east corner of existing building will be for a golf shop expansion and kids area. North western side of building expansion will be the wedding/event/dining and kitchen expansion.

He showed the floor plan – everything on the right side will be bar, café, event dining, restaurant. The left side of the floor plan is geared toward the golf shop, administrative offices.

He showed slides of general architecture to match the current clubhouse.

He showed the pickleball building elevation schematic and rendering.

The applicant believes this is a great project that will help continue the planned renovation and re-creation of the club at ArrowCreek.

Mr. Snelgrove said these will be heard separately. RZA will go first before SUP/Admin permit will go forward. If that gets approved, then the SUP/Admin will go forward for approval.

Tom Burkhart asked if anyone is in opposition to this project. Mr. Snelgrove said not that they know of. He said they held two open house for neighbors who are in close proximity. He said for the second open house, everyone was invited with 200+ people in attendance. He said they haven't received any negative feedback.

Tom Burkhart asked member percentage. Representative said 48% are current members. Mr. Snelgrove said by offering other activities, it will be a benefit and asset to the community.

Shaun O'Harra asked about traffic studies. Mr. Snelgrove said traffic engineer Paul Solaegui analyzed the project and said the traffic wouldn't trigger a traffic study. Mr. Snelgrove said they were drastically over parked. He said there was a proposed shopping center – that was a lot of traffic proposed, but the shopping center never panned out.

Gary Pestello, representative, said the County has been great. He said this has been unlawfully compliant and hope to get lawfully compliant. For sustainability of the club, this will be a finest facility in northern Nevada. Amenities and offerings will be expanded for the community. It will be property tax revenue for the County. Property values will be increased. Best fire break for the community.

MOTION: Tom Burkhart moved to recommend approval Regulatory Zone Amendment Case Number WRZA18-0009 (Club at Arrowcreek). Shaun O'Harra seconded to motion to recommend approval of WRZA 18-009. Motion passed unanimously.

MOTION: Shaun O'Harra moved to recommend approval Special Use Permit Case Number WSUP18-0020 (Club at Arrowcreek – Conventions and Meeting Facilities and Grading). Tom Burkhart seconded the motion to recommend approval. Motion passed unanimously.

MOTION: Kimberly Rossiter moved to recommend approval **Administrative Permit Case Number WADMIN18-0015 (Club at Arrowcreek – Indoor Sports and Recreation**). Shaun O'Harra seconded the motion to recommend approval. Motion passed unanimously.

ADJOURNMENT – the meeting adjourned at 7:26 p.m.

Number of CAB members present: 4 Number of Public Present: 20 Presence of Elected Officials: 0 Number of staff present: 2